CITY OF **NEW CASTLE COMPREHENSIVE PLAN**

RESOLUTION #04022018-1 LOCAL RESOLUTION APPROVING THE PLAN

WHEREAS, the City of New Castle had identified adequate reason to analyze a comprehensive plan for the City, and

WHEREAS, the City of New Castle has hired American Structurepoint, Inc. to define and describe the issues, advise us of our options, and make recommendations to address this issue in the near future, and

WHEREAS, the City of New Castle has received federal Community Development Block Grant dollars from the Indiana Office of Community and Rural Affairs to fund this study and has contributed \$5,560 as local match for this project, and

WHEREAS, the City of New Castle has reviewed the process and completed study thoroughly and is satisfied with the services performed, information contained therein, and methodology applied;

WHEREAS, the City of New Castle has received 10 copies of this document for our records and will keep them on file in the town offices for future reference, and

BE IT RESOLVED by the City of New Castle that the final document is hereby approved.

ADOPTED BY THE COMMON COUNCIL OF THE CITY OF NEW CASTLE THIS 2" DAY OF April , 2018.

Greg York, Présiding Officer, Common Council, City of New Castle, Indiana

Christy York Clerk-Treasure

AYE

NAY

APPROVED BY ME THIS DAY 2018.

Greg York, Mayor of the City

Of New Castle, Indiana

York isty Clerk-Treasurer

Τ

| ABLE OF CONT | ENTS |
|--------------------------|------|
| | |
| PLAN OVERVIEW | |
| PLAN PURPOSE | |
| THE PLANNING PROCESS | |
| COMMUNITY PROFILE | |
| HISTORY | |
| PAST PLANNING EFFORTS | 14 |
| DEMOGRAPHICS | |
| EXISTING CONDITIONS | 34 |
| RECOMMENDATIONS | |
| THE ANALYSIS | |
| THE COMMUNITY VISION | |
| GOAL TOPICS | 56 |
| OBJECTIVE STATEMENTS | |
| STRATEGIES | |
| CRITICAL PATH STRATEGIES | |
| | |
| ONLINE SURVEY RESULTS | |
| PUBLIC WORKSHOP RESULTS | |
| HENRY COUNTY STRATEGIES | 124 |

ACKNOWLEDGMENTS

STEERING COMMITTEE

Greg York | Mayor

Carrie Barrett | Main Street Group Patty Broyles | City Park Board Emily Farris | Henry County Farmers Market Brenda Grider | New Castle Bookkeeper Cathy Hamilton | HOPE Initiative Ed Hill | City GIS/MS4/ADA Kendra Kennedy | Mayor's Office Missy Modesitt | Chamber of Commerce Corey Murphy | New Castle / Henry County EDC Dave Nantz | Historic Preservation Commission **Rex Peckinpaugh** | City Council Lynn Perdue | City Council

CITY COUNCIL

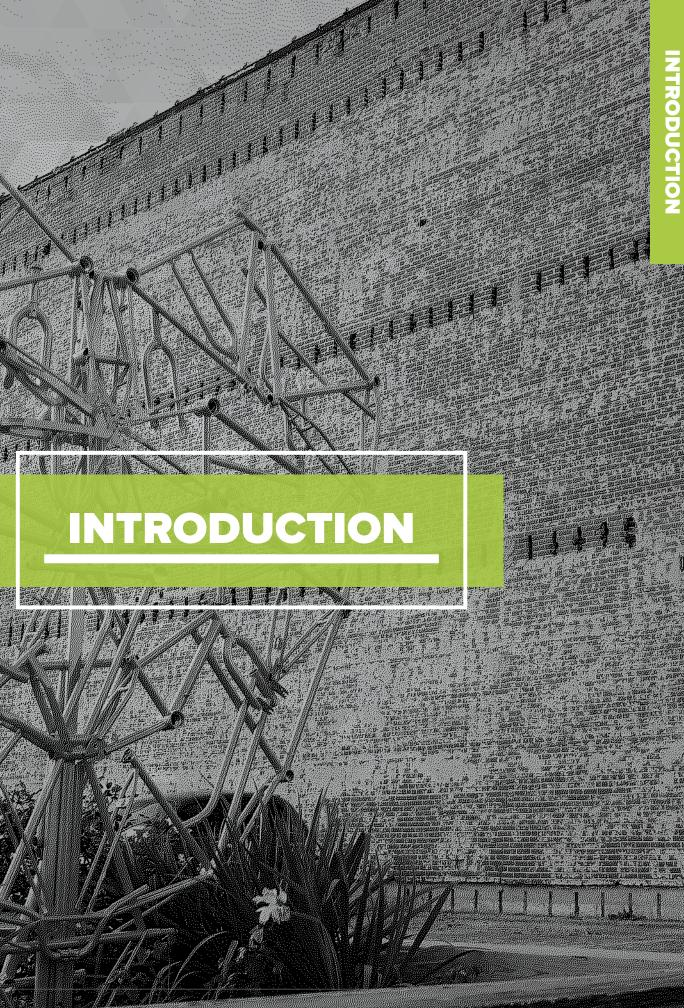
Mark Koger | City Council President Jeff Hancock | City Council VP Mary Brewington | City Council Aaron Dicken | City Council **Rex Peckinpaugh** | City Council Lynn Perdue | City Council Jerry Walden | City Council

SPECIAL THANKS

Thank you to everyone who participated in the stakeholder focus group meetings, online survey, and public workshop event. The participation and feedback from the community of New Castle helped make this planning process a success.



antio





PLAN OVERVIEW

WHAT IS A COMPREHENSIVE PLAN?

A comprehensive plan is a strategic guide containing A comprehensive plan is not a rezoning document, policy statements for effective decision-making in and the zoning classifications within the city do both private development projects and community initiatives for the public good. The purpose of the forth. Any future zoning changes within the city, plan is to guide the community through the realization whether initiated by New Castle or by a private land of their vision. A comprehensive plan is the vehicle owner, must follow standard Indiana law and the with which a community's decision makers are able to control the quality, quantity, and location of their growth. It provides both a snapshot of the current only piece of the decision-making process and is point in time and a vision for the future, guiding long- not the solution for all the community's challenges. term investment, growth, and development.

infrastructure decisions, and helps gather input from a variety of sources to build consensus around the plan. In its most effective form, it is a living document that should be updated as change occurs among land use, transportation, infrastructure, resources, demographics, and priorities within the community.

not change because of the recommendations set city's process for rezoning a property, updating, or amending, the text of the ordinances. It is not the Recommendations within the comprehensive plan may require further, in-depth studies in order to A comprehensive plan assists policy, land use, and provide the best possible solutions to certain issues.

PLAN PURPOSE

WHAT IS THE PURPOSE OF THE NEW CASTLE COMPREHENSIVE PLAN?

The New Castle Comprehensive Plan is a long-term The process to develop the New Castle strategic guide to help the community manage and facilitate stable and desired economic growth to achieve the desired community goals as described in this document. The plan is designed to showcase the existing conditions of the community, determine the desired goals and objectives, and illustrate starting point and the current strengths, weaknesses, appropriate strategies to achieve the overall vision. In addition to guiding local government officials, the plan also serves to guide other non-government community organizations, leaders, and all citizens in designing the future of their community.

The plan is intended to be a living document that is utilized by public and private entities as they make decisions about the future. To remain applicable and effective, the plan should be re-evaluated, and updated, if necessary annually, or when major changes occur in the economy, demographics, land uses, and infrastructure. As growth or changes occur, this plan will provide a framework to further the welfare of the people of New Castle by creating convenient, equitable, healthful, efficient, and attractive environments for present and future generations to live.

Comprehensive Plan began with in-depth research to understand the current state of the City including land use, transportation, demographics, the economy, and the environment to make an educated projection as to what the future holds. By understanding the and vision, the community can then start to organize goals and strategies to achieve the vision. The process engaged local leaders and organizations as part of the visioning process; without their input the vision for the future of New Castle would be unclear and potentially misquided. Bringing all these individuals together had benefits beyond the creation of this planning document. It also resulted in an open line of communication among agencies and organizations that are related and should be communicating more frequently to work together more closely to achieve their common goals. Engaging these various groups allows the plan to be relevant and meaningful to many people. It also creates some accountability between the general community and the City leadership.

DID YOU KNOW?

- of public ways, public places, public lands,

THE COMMUNITY ENGAGEMENT

THE STEERING COMMITTEE

The project steering committee was comprised of a number of local volunteer leaders, organization members, businesses owners, and community members. The project steering committee was instrumental in auiding the consulting team in terms of the overall planning process and the recommendations of the final plan. During the process, the committee helped identify the city's strengths, weaknesses, threats, opportunities, future vision, and community values. Throughout the project, the committee met on a regular basis to discuss key benchmarks and review draft materials. During the process, the group challenged assumptions, ideas, and public outreach results in order to create the best plan possible for the City of New Castle.


THE STAKEHOLDER GROUPS

A team of professional planners met with community stakeholders of the City of New Castle with a direct connection to one or more of these four important topics of a community -

- City Administration and Utilities (included city staff and department leadership related to streets, public safety, parks, utilities, zoning and general administration)
- Housing and Real Estate (focused on the local housing market, housing products, and neighborhoods)
- Education and Workforce Development (included school, economic development leaders, county visitors bureau, Main Street leaders and downtown property owners)
- Local Elected Officials (focused on local and regional strengths, weaknesses, opportunities, and threats)

During the meetings, the consultant team and stakeholders were able to dig deeper into these important community topics. The detailed information provided during these meetings were instrumental in developing the initial thoughts and ideas of how best to improve the future of New Castle. The results of these stakeholder group meetings were presented back to the steering committee and used to craft and refine the draft objectives and strategies.





THE ONLINE SURVEY

An online survey was used to gather the community's feedback on the future vision and values of New Castle. This online survey asked participants numerous open-ended questions to discuss their opinions on their likes, dislikes, strengths, and weaknesses of the City of New Castle. The thoughts and ideas generated from the survey helped the project team generate the goals, objectives, and strategies identified in this plan in order to achieve the community vision.

The Steering Committee was impressed with the amount of feedback and variety of participants that contributed via the online survey. This response was expected given their success with previous efforts and the level of public interest in community planning.

THE PUBLIC WORKSHOP

On December 12, 2017, the project team hosted an open-house style public workshop event at the City of New Castle Council Chambers. The public was invited to attend the event in order to provide feedback to the draft vision, goals, and objective statements. In addition, a mapping exercise invited participants to draw on the map to illustrate potential projects, problem areas, recently completed projects, and more.

WORD CLOUDS

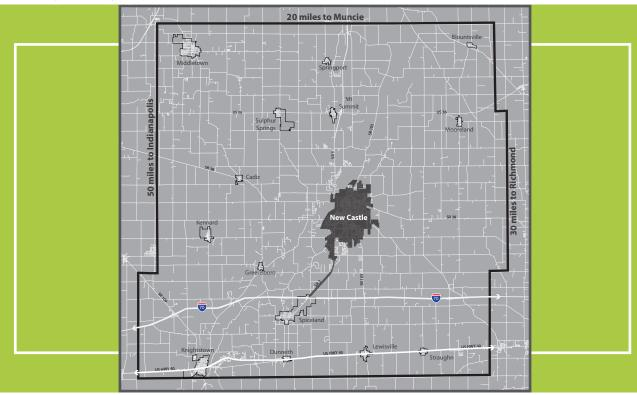
found in the appendix section of this document.

The project team used Word Clouds to compile and analyze the results of the online survey. A Word Cloud is a tool used to quantify words and illustrate them in a graphic representation of the results. The larger the word appears within the Word Cloud, the more frequently the word was used by participants responding to the questions. The detailed results of the 470 online survey responses can be

The feedback gathered from the public workshop and the online survey was presented back to the Steering Committee to further refine the vision, goals, and objective statements developed in this plan. The more detailed comments and mapping exercise along with the information gathered from the Steering Committee and Stakeholder groups contributed to the development of the strategies within this plan.



Henry County, Indiana



HISTORY

New Castle, Indiana is located approximately 50 miles east of Indianapolis and 30 miles south of Muncie, and serves as the county seat for Henry County. The city makes up nearly 7.5 square miles along the Big Blue River. New Castle sits almost directly in the middle of the county and is the largest incorporated area in the county. It was founded in 1821 by Ezekiel Leavell and named after his hometown in Kentucky. By the 1890s the city's manufacturing industry had taken off with the production of automobile parts and steel production. In 1907, the largest automobile assembly plant in the world opened in New Castle, Indiana. The Maxwell-Briscoe and later Chrysler Plant manufactured and assembled cars until 2009 when the economy started on a downhill trend. Today, New Castle is home to the largest high school fieldhouse and the Indiana Basketball Hall of Fame, among other notable destinations.







PAST PLANNING EFFORTS

The following pages provide an overview of the past planning efforts to guide, or prepare for, future development and redevelopment opportunities throughout the city. There have been several plans and studies completed in the last 10 years that reveal the community's desire to not only prepare for the future, but to improve the quality of life offered in New Castle.

Each past planning effort is unique and offers a special perspective into the desired goals and outcomes of the city. A brief summary for each past plan is provided to better understand the content and its purpose.

A Master Plan Program for New Castle, Indiana, 1964

Overall objectives

- Development of well-balanced neighborhoods
- Community facilities
- Improvement of existing streets and installations of new streets
- Recommendation and solicitation of adequate transportation facilities
- Elimination of substandard
 structures and environments in all
 neighborhoods
- Continued planning

City of New Castle Wellhead Protection Program and Management Plan, 2000

- Provides location of well fields and wellheads surrounding New Castle
- Includes an inventory list with the well number, diameter, screen interval, aquifer thickness, and capacity
- Identifies the one-year and fiveyear time of travel surrounding the wellheads
- Discusses the land use and implications associated with the land surrounding the wellheads
- Identifies potential pollution sources using a map and a table containing additional information



Identifies 12 desired projects

- Airport runway expansion
- New Aquatic park
- Centralized fueling system
- Downtown redevelopment
- New Emergency training center
- Fire station relocation
- Long-term control plan
- Introduce Semi-automated trash removal
- New Senior citizens center
- Sewer infrastructure expansion
- Truck bypass
- Washington Street improvement

Long-Term Control Plan, 2007

- Provides a phased approach to control combined sewer overflow
- The goal is for the city to have a system that will be in compliance with the state water quality standards and Clean Water Act requirements.
- Provides exact locations, improvement requirements, and cost estimates

Northside Study, 2011

- Focuses on the Livability Principles created through the Partnership for Sustainable Communities, U.S. Department of Housing and Urban Development (2009)
- Includes an analysis of the area north of Broad Street
- Provides the resident survey results that covers questions regarding housing, code enforcement, sidewalk, and street conditions in their neighborhood
- Provides matrix tables for each goal that includes the recommendations, time frame, estimated cost, funding resources, and implementation

Bike and Pedestrian Master Plan, 2014

- Establishes on-road bicycle facilities, pedestrian facilities, and shared-use paths for users
- Includes the public participation process and summaries of each meeting
- Illustrates exact dimensions and lay outs of various types of roadways in section view drawings
- Provides over 80 BLOS/PLOS (bicycle/ pedestrian level of service) ratings for nearly all road segments
- Includes an extensive list of recommended priority routes and phasin
- Addresses design specifications, funding opportunities, and cost estimates

Comprehensive Plan, 2013 (Started but not completed)

- Established a vision as, "Seeking to have current citizens and those yet to come feel safe and welcome and to know there is a critically thoughtout plan that includes them, this city will take proactive steps in creating a healthier environment that is both safe and aesthetic, visible by our love for the arts and our sidewalk and bike path system, as well as a renown rails-to-trails program."
- Organized into four chapters
- Provides matrix charts for each objective answering the questions- what, why, who, when, and how

Downtown Strategy Plan, 2014

- Identifies key issues and opportunities for the downtown
- Included three primary strategies; create a downtown core of new activity, improve impression of downtown entry corridors and connections to New Castle, and strengthen downtown organization, programming, and business mix
- Each primary strategy has secondary strategies to support/accomplish the primary
- Provides an action plan matrix that identifies the next steps, who is responsible, partnerships funding resources, cost estimates, and time frame

Housing and Livability Study, 2014

- Focuses on the Livability Principles created through the Partnership for Sustainable Communities, U.S. Department of Housing and Urban Development (2009).
- Provides 10 final recommendations ranging from branding of the city to removing functionally obsolete and unusable structures
- Includes demographic, economic, and housing supply analysis for New Castle
- housing strategies that correlate with the Livability Principles

New Castle- Henry County Municipal Airport Plan, 2016

- Provides existing airport facility map with approximate acreage, runway lengths, and taxiway length
- Includes future airport facility map illustrating improvements, additions, and expansions.
- Lists the last four airport improvement grants, how much money was awarded, and how it was used.
- Recognizes the completed effortsenvironmental assessment plan, airport layout plan, land acquisition for construction and partial approach protection, Phase 1 West Grading and Drainage
- Updated annually

Indiana Comparative Rate Study Sewer, 2016

- Summarizes a study of rates and charges for sewage treatment by many (370) municipally owned systems in Indiana
- Compares rates and charges from
 October 2011 to December 2015
- Calculates the percent change of monthly billing from October 2011 to December 2015
- Analyzes the percent increase of other expenses during this time such as medical care, electricity, natural gas, gasoline, etc.

Indiana Comparative Rate Study Water, 2016

- Summarizes a study of rates and charges for water works by many (356) municipally owned systems in Indiana
- October 2011 to December 2015

SANTA S HERE

- 7 PM

-

- The report shows an 18.4 percent increase in the cost water based on usage of 4,000 gallons per month
- The statewide average charge for 4,000 gallons of water usage was \$26.47.
- For communities, like New Castle, with a population between 15,001-25,000, the average charge was \$20.16.

Active Living Workshop, 2016

- Includes the top priorities identified by

Income Study, 2017

- in New Castle are in the low-moderate

Five-Year Park Master Plan, 2016

- resources found in New Castle
- Recognizes five historic districts within

New Castle Water Works Annual Water Quality Report, 2017

procedures for the New Castle Water

nry To

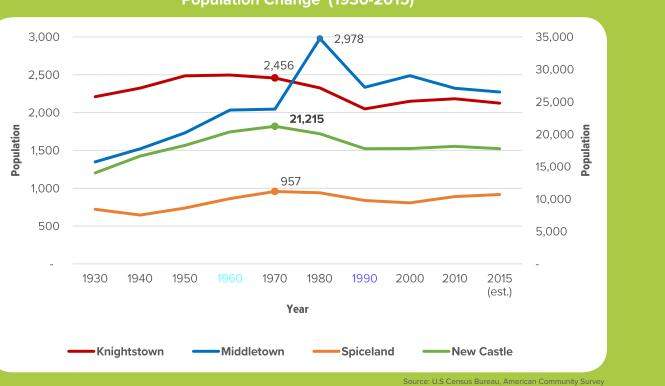
munit

- Gives a chart that breaks down the

DEMOGRAPHICS

The following analysis is based on data collected by the U.S. Census Bureau. For better understanding of the quantitative data, New Castle was compared to the state of Indiana, Henry County, and surrounding communities such as Knightstown, Middletown, and Spiceland. Greenfield, Richmond, and Muncie were used as comparison communities outside of Henry County. The Community Profile reveals the past, present, and future demographic and economic trends of New Castle, Indiana.

- In 2015, New Castle's total population was listed as 17,755 with a male population of 8,438 (47%) and female population of 9,317 (53%).
- Henry County as a whole had a total population of 48,958 in which 52% were male and 48% were female. In the same year, Indiana's total population was listed as 6,612,768 with a male population of 49% and female population of 51%.
- New Castle's population change over time reflects the same pattern as Henry County. The city continued to grow every year until 1970. Between 1980 and 1990, there was an 11.5% decrease in population. Since then, the population has hovered around 18,000 with very little movement in the last 15 years. From2010-2015, there was only a 1% decrease.

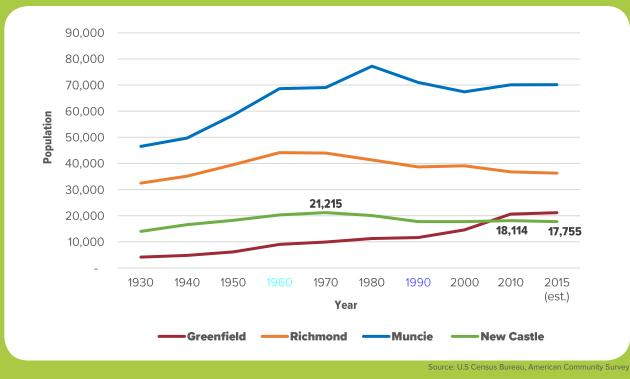


- New Castle is the most populated community in Henry County followed by Town of or City of Middletown with a population of 2,272, Town of Knightstown (2,123), and Town of Spiceland (917).
- New Castle has an aging population with 30% of the population between the ages of 45-64 and 17% of the population over the age of 65.
- Older adults, ages 45-64, make up the largest age group in New Castle. Similarly, older adults make up the largest age group in Henry County (28.7%) and Indiana (26.4%) as well.
- The population pyramid shows that there is a significantly larger amount of older (85+ years) women (4.3%) than men (1.3%) in New Castle.
- More aging women than men seems to be a common trend in both the county and state, but the difference is that the percentage is relatively higher (3%) for New Castle. In Henry County, there are 2.2% more older women than men. In Indiana, there is only a 1.3% difference.
- The median age in New Castle is 41.4, which is 4 years older than the state median at 37.3.

Population Change (1930-2015)



New Castle, IN Population (1930-2015)



Henry County, IN City & Town Populations (1930-2015)

RACE & HISPANIC ORIGIN

- The vast majority of New Castle identifies as Caucasian (94.4%). New Castle has a significantly larger percentage compared to the State of Indiana at 84.4%
- New Castle's racial composition is similar to that of Henry County with 95.5% of the total population identifying as white/Caucasian.
- Approximately 2.3% of the population identifies as two or more races and 2.5% of the population identifies as being of Hispanic or Latino in origin.



- The percentage make up of people who identify as two or more races is consistent with Indiana, but the percentage of Hispanic or Latino is greater at 6.4%.
- The racial diversity of New Castle is similar to that of Henry County, while Richmond and Muncie have a lower percentage of Caucasians and a higher percentage of people who identify as black or two or more races.

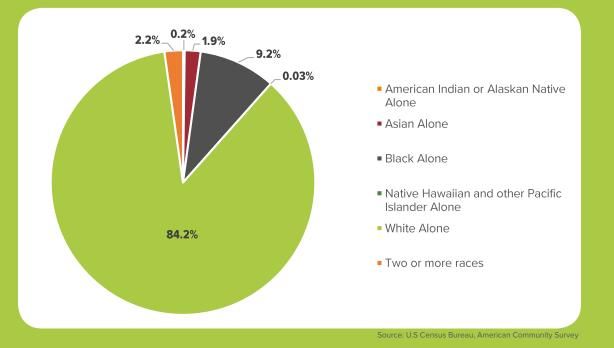
New Castle, IN Population by Race (2015)

- American Indian or Alaskan Native Alone
- Asian Alone
- Black Alone
- White Alone
- Two or more races

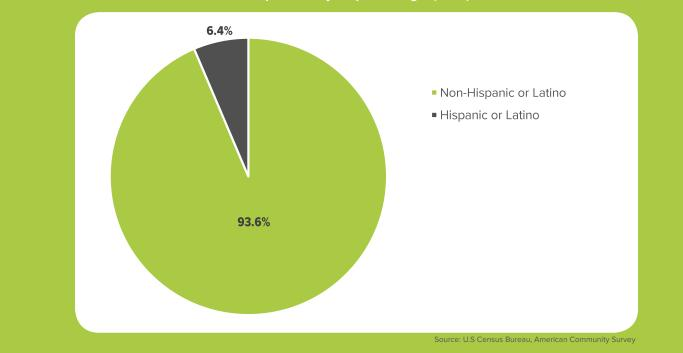
New Castle, IN Population by Hispanic Origin (2015)

- Non-Hispanic or Latino
- Hispanic or Latino



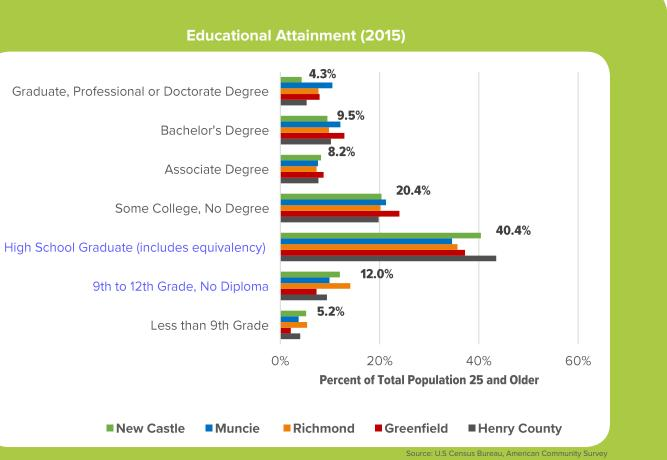


Indiana Population by Hispanic Origin (2015)



EDUCATION

- Of the communities in Henry County, educational attainment is the highest in New Castle followed by Middletown. 40% of residents have obtained a minimum of a high school diploma or equivalent.
- New Castle falls in between Henry County and Indiana. Henry County's data reveals that 43.5% of residents have obtained a high school diploma or equivalent while Indiana as a whole only has 34.6%.
- Over 22% of residents have completed some type of secondary education which includes an associate degree, bachelor's degree, and graduate, professional, or doctorate degree.
- New Castle's data reflects the same as Henry County for residents that have earned a degree, but it is significantly lower than the state's population at 32.3%.



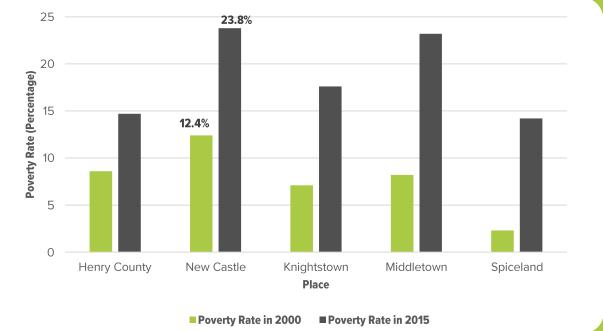
- Of the communities in Henry County, educational attainment is the highest in New Castle followed by Middletown.
- When compared to Greenfield, Muncie, and Richmond, Greenfield has the largest amount (12.9%) of residents that have earned a bachelor's degree, while New Castle has the lowest at 9.5%.
- When compared to Greenfield, Muncie, and Richmond, Muncie has the largest amount (10.5%) of residents that have earned a graduate, professional, or doctorate degree, while New Castle has the lowest at 4.3%.

INCOME AND POVERTY

- The median household income for New Castle in 2015 was \$32,840, which is significantly lower than Henry County (\$41,955) and Indiana (\$50,532).
- For New Castle, there was a 22% decrease in the median household income between 2000 and 2015. This is very similar to Henry County, which experienced a 23.3% decrease.
- In comparison to Richmond, Muncie, and Greenfield, Richmond was the only comparison community to have a positive (7.2%) change in median household income.
- In 2015, 24% of New Castle's population and over 30% of children under the age of 18 were living below poverty level.

- New Castle experienced a 92% increase in the poverty rate between 2000 and 2015. In comparison to Henry County, this percent change is high, but Indiana experienced an even greater percent change of 130%.
- After reviewing the national poverty rates and also some surrounding states, it suggests that New Castle and the State of Indiana had a significantly larger increase in poverty than the United States and Ohio. The nation experienced a 27.4% increase and Ohio experienced a 46.2% increase.

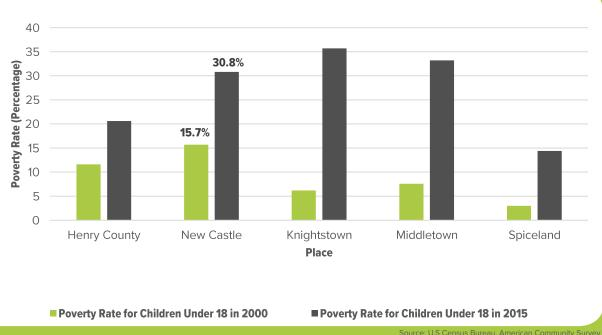






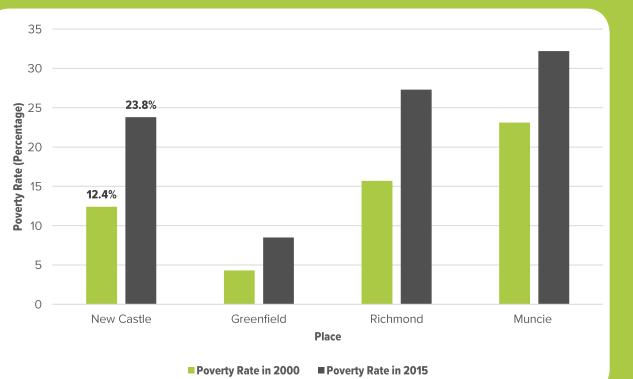
Median Household Income (2000 and 2015) Adjusted in 2015 Dollars

iource: U.S Census Bureau, American Community Survey



Poverty Rates (2000 and 2015)

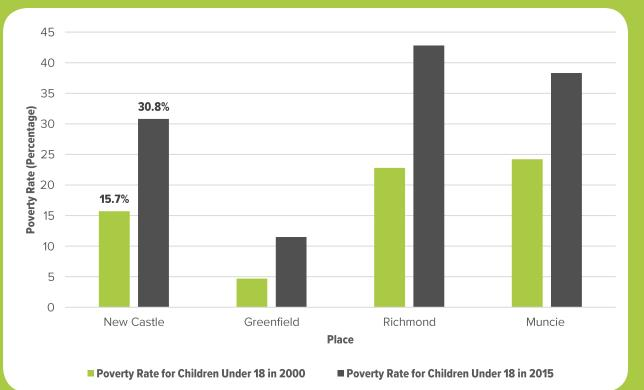
Poverty Rates for Children Under 18 (2000 and 2015)



Poverty Rates (2000 and 2015)

sus Bureau, American Community Survey

Poverty Rates for Children Under 18 (2000 and 2015)

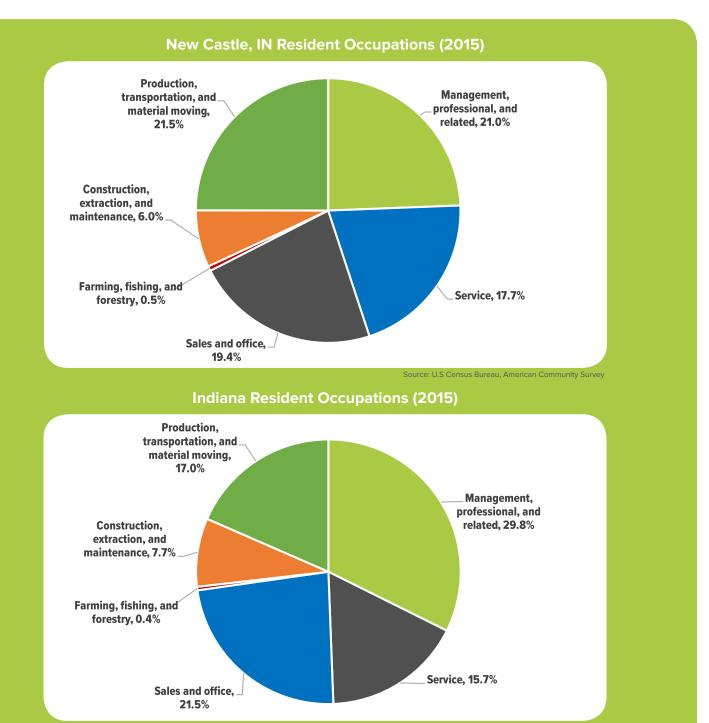


Source: U.S Census Bureau, American Community Survey

OCCUPATIONS

- Occupational trends in New Castle reflect that • For Indiana, management, professional, and of Knightstown, Middletown, and Spiceland related businesses (29.8%) has the largest with production, transportation, material moving percentage of people, followed by sales and and management, professional, and related office (21.5%). businesses being the top two occupation • Farming, fishing, and forestry is the smallest categories. occupation category in New Castle with only • The majority of the labor force work in either 0.5%.
- production, transportation, and material moving (21.5%), or management, professional, and related businesses (21%).

NEW CASTLE, INDIANA COMPREHENSIVE PLAN



• This is data is consistent with Indiana as a whole. Farming, fishing, and forestry make up only 0.4% of occupations.

Source: U.S Census Bureau, American Community Survey

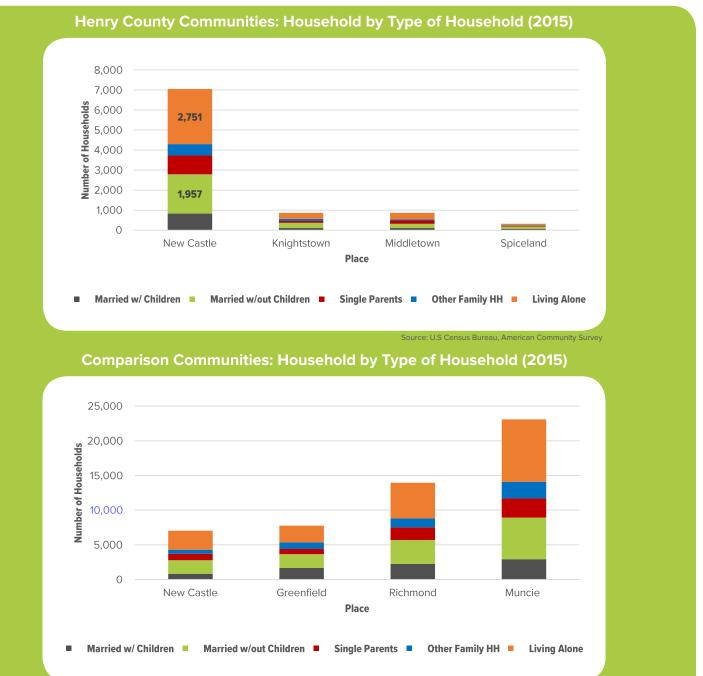
LABOR FORCE & INDUSTRY

- As of 2016, New Castle had an unemployment rate of 11.6%, which is significantly higher than Henry County and Indiana. Henry County has an unemployment rate of 4.6% and Indiana has a rate of 4.4%.
- In 2015, New Castle's total labor force consisted of over 7,500 workers, of which nearly 86% were employed.
- The largest job providing industry in Henry County is in health care and social services, closely followed by retail trade, manufacturing, and accommodation and food services.
- By average earning per job, the utilities trade far surpasses any industry, providing an average earning of \$81,304.00. It is followed by finance and insurance at an annual average wage of \$46,711 and manufacturing at \$45,845.

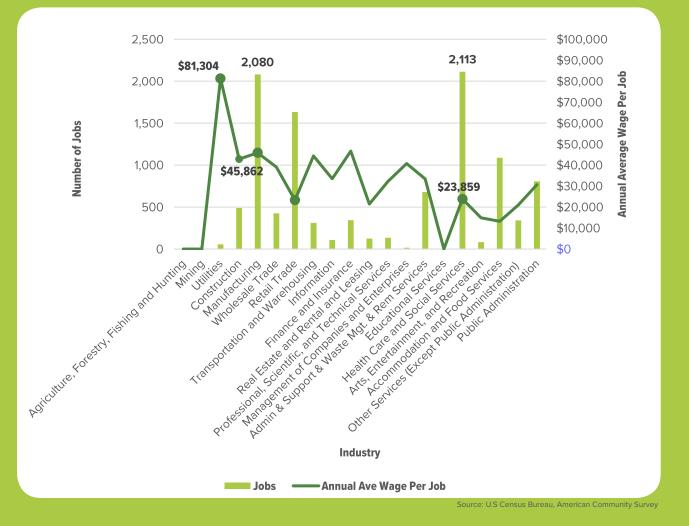
HOUSEHOLDS

- New Castle households consist of 58.3% familiand 41.7% non-family households. This data reveals that New Castle has more non-family households than Henry County (33.1%) or Indiana (33.8%).
- In New Castle and Henry County, the majority family households are married couples withou children.
- New Castle has the highest percentage of residents living alone when compared to all other comparison communities (Knightstown, Middletown, Spiceland, Greenfield, Richmond and Muncie).

NEW CASTLE, INDIANA COMPREHENSIVE PLAN



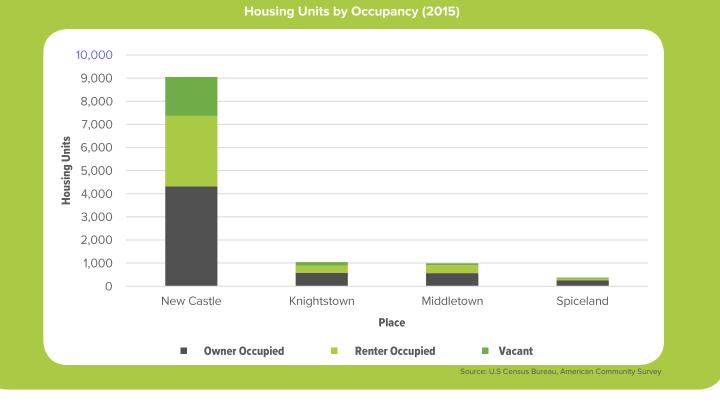


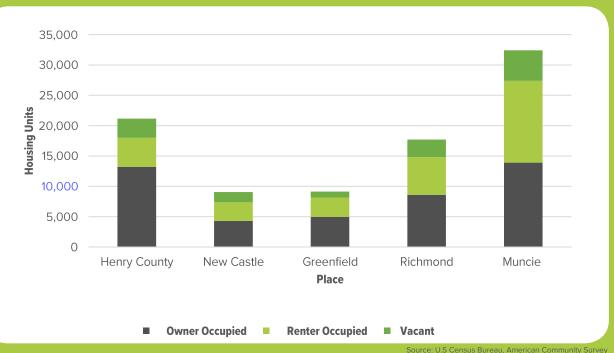


NEW CASTLE, INDIANA COMPREHENSIVE PLAN

| ily v of | • In 2015, the average household size of 2.3 is smaller than the average for Henry County and Indiana. Because New Castle has a larger percentage of non-family households, it isn't uncommon for the average household size to be smaller. |
|-------------|--|
| , d, | • In 2015, 75% of housing units in New Castle were 2-3 bedroom units, only 10% of units had 4 or more bedrooms. This data reveals that a larger household size may not be possible with the current housing stock due to the number of bedrooms in the majority of the units. |

Source: U.S Census Bureau, American Community Survey



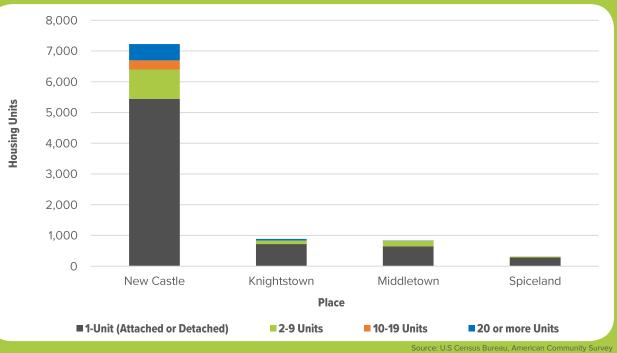


HOUSING UNITS

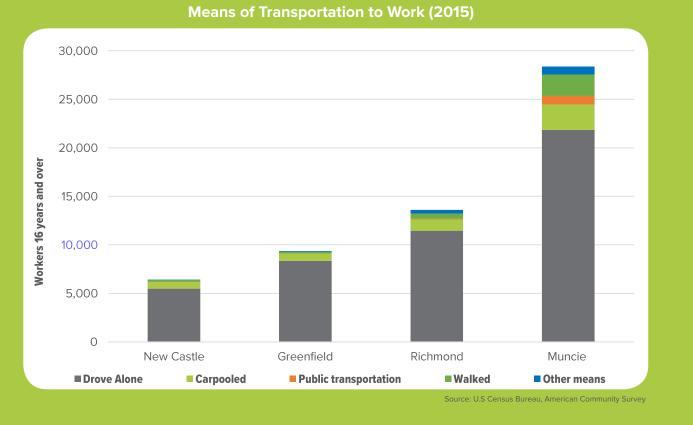
- In New Castle, nearly 82% of the housing stock is occupied. Of these, 47.7% are owneroccupied units and 33.8% are renter-occupied units.
- Henry County had 85% of the housing stock is occupied. Of these, 62% are owner-occupied and 23% were renter-occupied units. Therefore, New Castle has over 10% more renter-occupied units when compared to the county.
- In Indiana, 61% of housing units are owneroccupied, leaving 28% of the units renteroccupied.

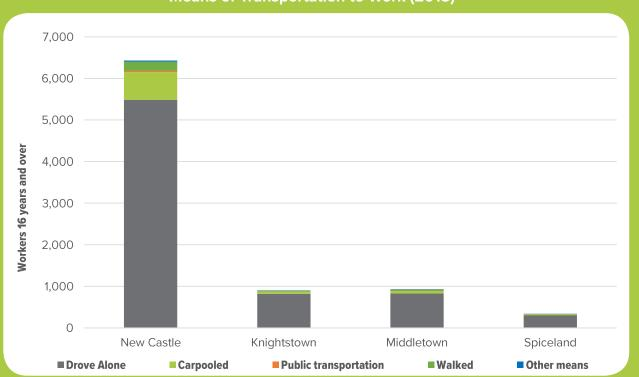
- New Castle's renter-occupied housing trend is similar to that of Greenfield (35%) and Richmond (35%).
- The vacancy rate of 18.5% is the highest in Henry County compared to Knightstown, Middletown, and Spiceland.
- Only 28% of the housing stock in New Castle was built prior to 1940. This percentage is much smaller than that of Knightstown (61%) and Spiceland (56%). But compared to Indiana (18%), New Castle has more than the average in housing that was built prior to 1940.

Housing Units by Type of Housing Unit (2015)



Housing Units by Occupancy (2015)



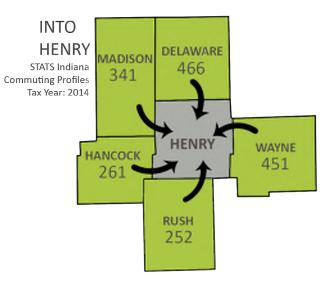


Means of Transportation to Work (2015)

Source: U.S Census Bureau, American Community Survey

MODES OF TRANSPORTATION

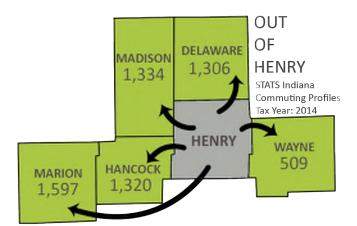
- Similar to most communities, the majority of New Castle workers drive alone to and from work.
- Compared to Henry County and Indiana, New Castle has a relatively high percentage (10%) of people that carpool to and from work.
- In New Castle, less than 2% of residents work from home whereas in Spiceland, nearly 6% of residents work from home. Indiana's average for people who work from home is slightly higher than New Castle at 3.3%.
- The mean travel time to work is 23 minutes for New Castle residents. The mean travel time to work is the same as the Indiana average. In comparison to Knightstown (28 minutes), Middletown (28 minutes), and Spiceland (25 minutes), New Castle residents have less of a commute to work.
- Out of the 6,644 workers over the age of 16 in New Castle, 82.6% of them drove alone to work. This percentage is very similar to the Indiana average at 81.6%. Although, New Castle has a higher percentage (3.4%) of people who walk to work than Indiana (2.1%).



NEW CASTLE, INDIANA COMPREHENSIVE PLAN

COMMUTING TRENDS

- About 75% of Henry County workers live and work in Henry County, while the remaining 25% live in the county but work elsewhere. This data shows that not all residents are finding careers within the county limits.
- Although there are some residents leaving for work, Henry County attracts 2,549 workers from outside of the county each day. These commuters make up 10% of the workers in Henry County.
- Commuting trends are important because the data reveals a lot about the labor force and job opportunities in the community. Some top issues attributable to the types of commuting trends and patterns experienced in Henry County include:
- There are likely to be more jobs outside of Henry County than inside the county, both in terms or the number of jobs as well as the jobs that match the skills, interests, and needs of Henry County's working population.
- There is a need for New Castle to better match the job needs of its resident labor force with the jobs available, while meeting the needs of the local labor force.
- The degree to which residents purchase goods and services locally declines, while the degree to which residents purchase goods and services out-of-town increases.
- Fewer consumers can lead to even fewer retail establishments, smaller selections of goods and services, and relatively higher prices for the goods and services that are offered.



33

EXISTING CONDITIONS

WHAT IS ZONING?

Zoning is a tool used to prevent incompatible uses in certain areas or from locating within proximity to conflicting land uses. A zoning map and/ or ordinance includes designated districts that determine the appropriate land uses for each parcel of land. Within each district, there are regulations stating the permitted types of development, lot sizes, building area, setbacks, among others. In addition to preventing conflicts, zoning can play a major role in preserving the community's character and enhancing the local quality of life. In order to ensure that New Castle is economically sustainable and a viable place to live, there should be a balance of uses including residential, commercial, industrial, etc.

The City of New Castle's existing zoning¹ includes the following zoning districts:

R1- Single-Family Residence - This district comprises the majority of the jurisdictional area inside of New Castle. The district is reserved for single-family dwellings only.

R2- Single- and Two-Family Residence - This district is a medium density residential district. In addition to single-family dwellings, two-family dwellings are permitted in this area.

R3- Single-, Two-, and Multi-Family Residence- This district includes the more densely built-up sections of New Castle. Single-family, two-family, and multi-family dwellings are permitted. The R3 district contains the lowest minimum lot size and building area requirements in New Castle.

C1- Local Business - This district is located in neighborhoods to provide the necessary shopping and services for residents. The primary function is to place convenience and goods close to the consumer. Banks, grocery stores, beauty shops, and movie theaters are just a few examples of permitted businesses in this district.

1 City of New Castle, Indiana Code of Ordinances

C2- General Business - This district can provide all types of business and service uses including warehouses, storage facilities, and some light industrial operations.

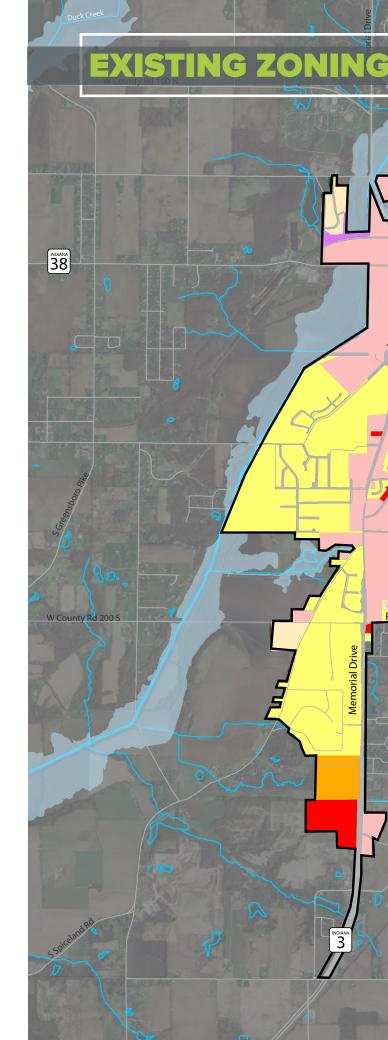
I1- Industry - This district embodies a substantial part of the existing industrial developments in New Castle. Only enclosed industrial operations are permitted in this district. The enclosed space can be used for storage, fabrication, and manufacturing.

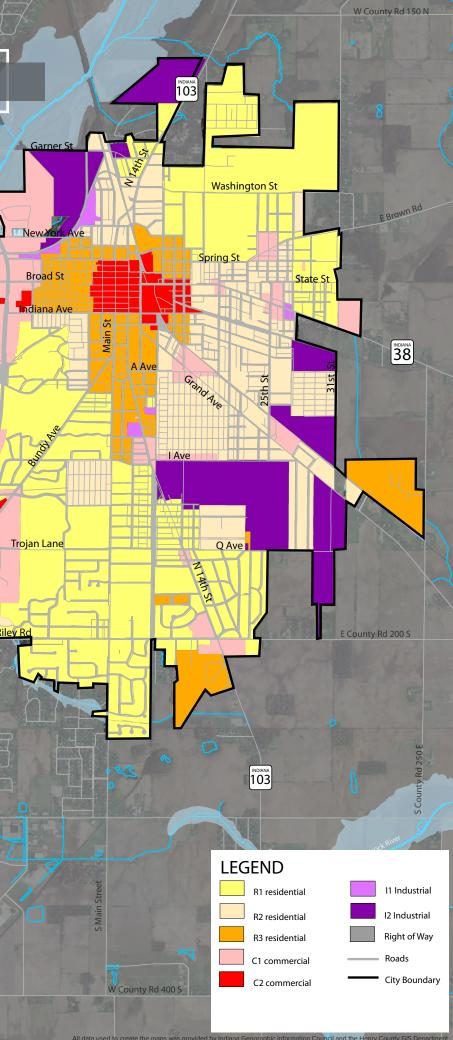
12- General Industry - This industrial district provides space for both enclosed and unenclosed operation for storage, fabricating, and manufacturing.

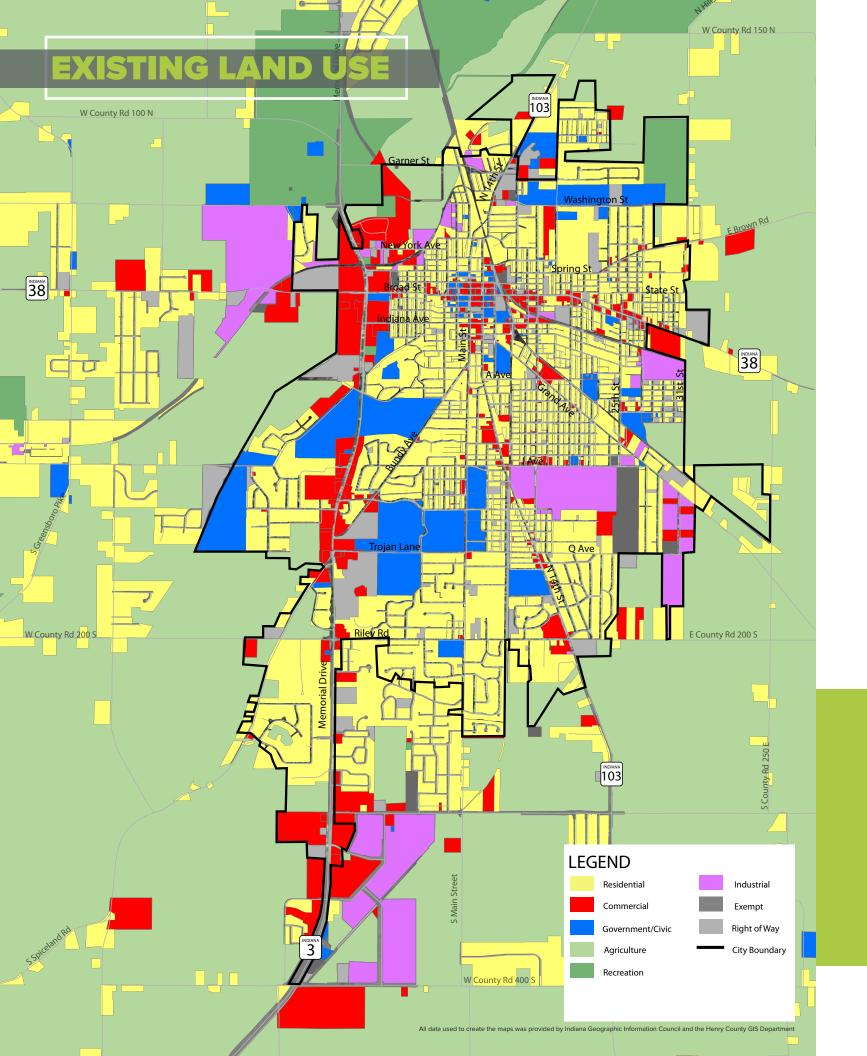
Often times, a zoning map is out of date the minute it is completed because there are new proposals, permits, and/or variances submitted daily to the city. For this reason, it is essential to review the zoning ordinance and map with the built environment. By doing this, it reveals problematic areas that should be addressed in the comprehensive plan. The following areas are just a few examples that will require further analysis:

- The wastewater treatment plant that is located along the Big Blue River is zoned R1 Single Family Residential.
- Osborne Park and Baker Park are zoned R1 Single Family Residential.
- Multiple parcels zoned for Industrial are being used as agriculture land.

At first glance, it appears that based on the descriptions for C1 and C2 commercial districts, that the zoning districts should be almost completely switched. The existing zoning map reveals that most of downtown New Castle is C2 commercial. This district can provide all types of business and service uses including warehouses, storage facilities, and some light industrial operations. Whereas, C1 commercial is meant for neighborhood convenient shopping and services. As it is now, all C1 neighborhood commercial is along Memorial Drive. This forces people to the commercial corridor rather than encouraging people to eat and shop downtown.







EXISTING LAND USE

Land Use is the term used to describe the type of acitivity that is allowed to occured on a parcel or in a structure located on the parcel. The map reveals development patterns that have occurred over time, potential conflicts or challenges, and opportunities for growth. The existing land use map shows not only New Castle but the surrounding area in Henry Township. This context is important in order to understand what is going on around the city limits and how it could affect New Castle. The table below includes the acreage and the percentage of total for each land use classification specifically in the New Castle City boundary.

By looking at the Existing Land Use map and the table below¹, it is apparent that most of the land in New Castle is used for housing. Development clusters have formed along Memorial Drive and Broad Street, which isn't uncommon since both roadways are classified as arterials through New Castle. These clusters are a mix of government/civic uses and commercial uses. According to the table, recreation accounts for 7 percent of the land in New Castle, but Memorial Park, which lies outside of the city limits, was included in that calculation. Therefore, recreational land use makes up a relatively small portion of New Castle. One finding to note is that Baker Park is considered to be a government/civic use on the map. Other places in New Castle that are considered government/civic uses include the wastewater treatment plant, school property, and government offices. Industrial uses in New Castle are mostly found along I Avenue on the east side of the city. Located directly outside of the jurisdiction are two fairly large industrial areas that offer convenient employment opportunities to New Castle residents.

| Land Use | Acreage | Percentage of Total |
|------------------|---------|------------------------|
| D (1) (1) | 2.442 | |
| Residential | 2412 | 36% |
| Commercial | 564 | 8.5% |
| Industrial | 366 | 5.5% |
| Government | 533 | 8% |
| Agriculture | 579 | 9% |
| Recreation | 478 | 7% |
| Exempt | 280 | 4% |
| Right of Way | 1397 | 21% |
| Utilities | 59 | 1% |
| Total | 6,668 | 100% |

1 Henry County Geographic Information System (GIS) data









TRANSPORTATION & CONNECTIVITY

Before making strategies and recommendations for New Castle's infrastructure system, a thorough analysis of the existing conditions must be completed. The U.S. Department of Transportation has created the Highway Functional Classification System which groups roads and streets into a class or group according to the character of service they intend to provide. Each year, the state department of transportation assigns a functional classification according to how the roadway is operating¹. In New Castle, there are roadways that are classified, "Other Principle Arterial," "Minor Arterial," and "Major Collectors." Minor Collectoss tend to be within the county's jurisdiction and all other roads are considered a local road. Listed below are some of the roadways in New Castle.²

Public Transportation

New Castle has a city bus that runs from 8 a.m. to 4 p.m. on the weekdays. There are three scheduled stops throughout the city located at the hospital, Walmart, and Maplewood Terrance apartments.

In addition to the scheduled stops, residents can make reservations by calling the dispatch number. It is a curb-to-curb service that allows the rider to tell the driver where they want to be picked up and when they want to arrive/return. All buses are handicap accessibility, and riders are required to wear seatbelts regardless of age or disability. The bus does include one-way fares which consist of \$1.00 for regular tickets and \$0.50 for youth, seniors, and qualified disabled.³



Other Principle Arterials

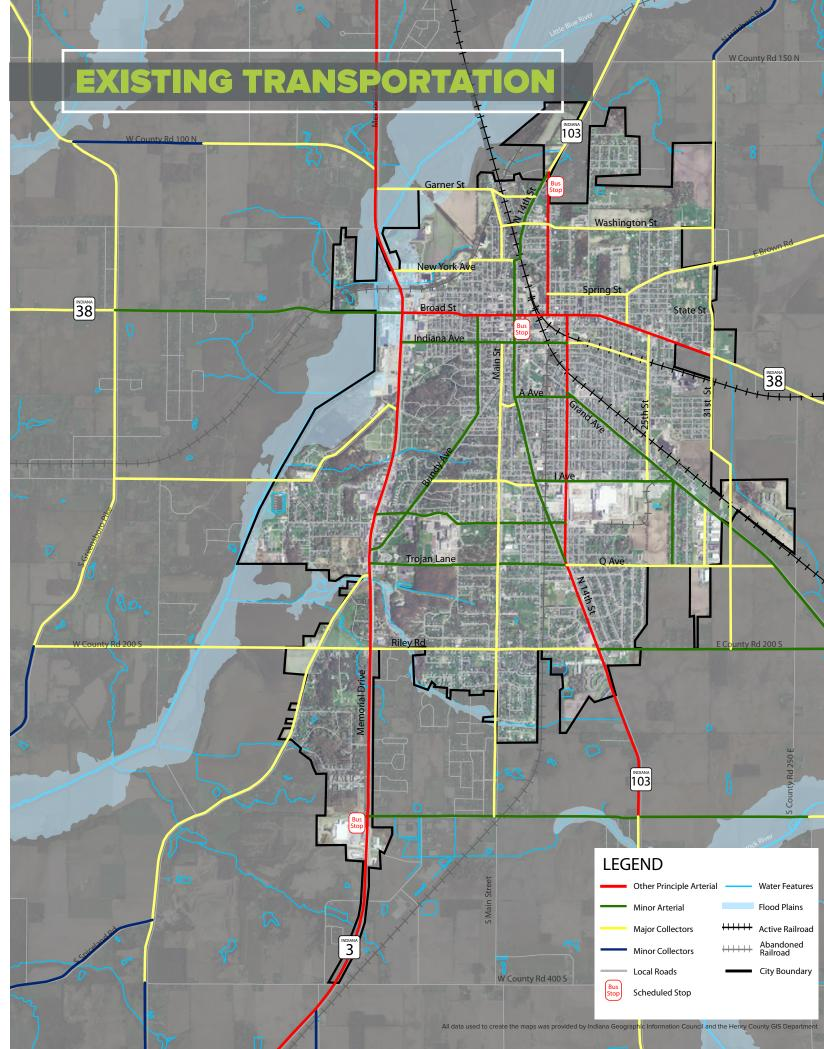
- State Road 3
- Memorial Drive

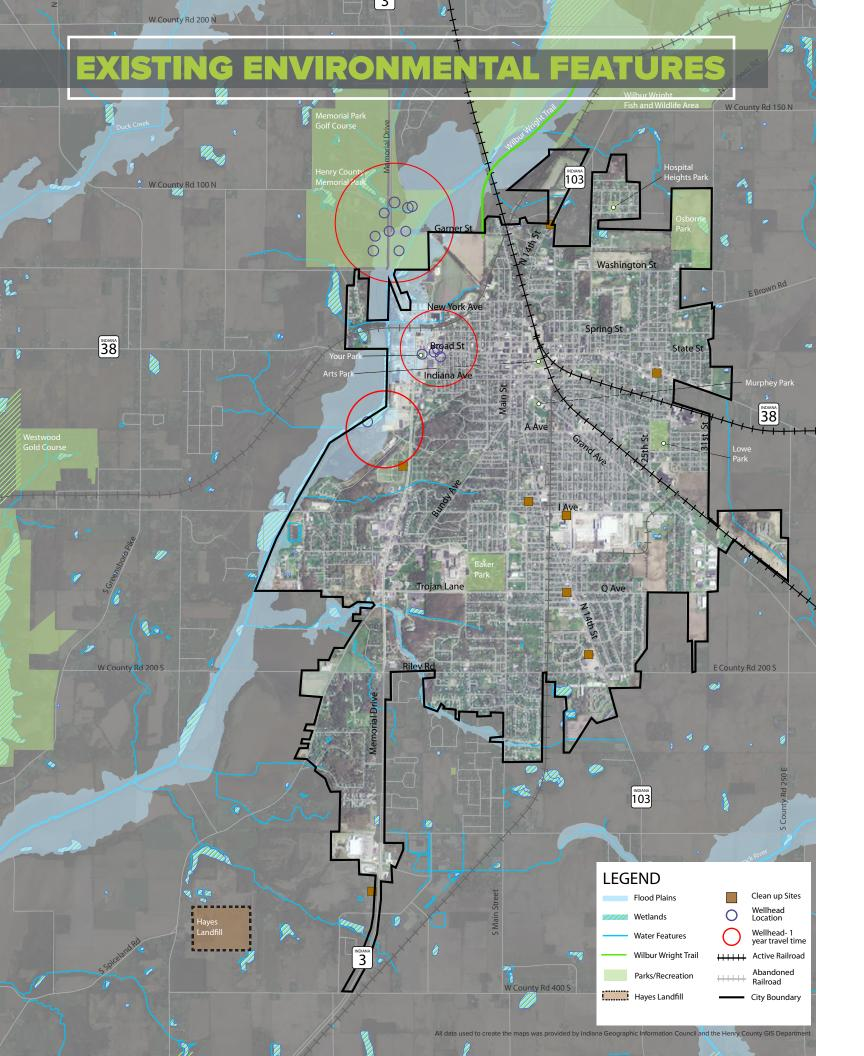
- State Road 38

Minor Arterials

Parkside Drive

- 1 Indiana Department of Transportation Website
- 2 Indiana Geographic Information Council, Indiana Map
- 3 City of New Castle Public Transit Website





PARKS, RECREATION, AND ENVIRONEMNTALLY SENSITIVE AREAS

Parks and Recreation

New Castle has several park and recreation areas cabins, softball diamonds, tennis courts, playgrounds, throughout the city. New Castle is home to the fishing areas, and more.¹ largest city park in Henry County, Baker Park. It is Westwood Park is another recreational opportunity located near Main Street and Parkside Drive. At Baker located about 3 miles west of New Castle. Visitors Park, residents can play shuffleboard, horseshoes, can enjoy a variety of activities such as fishing, hiking, or basketball. The park includes two large shelter camping, and mountain biking. This park is governed houses with water and electrical hook up nearby by the Blue River Conservancy District, which is for rent and four small shelters available first come, responsible for building and maintaining flood control first serve. There is a covered stage area for events, structures along the Big Blue River. Westwood Lake a large playground for youth, and a dog park. Also, is the result of one of those structures.² Baker Park is known for the Aquatic Center with a large pool, splash pads, bath house, and concessions. Across the street from Baker Park is New Castle's Action Sports Park for skateboarding and BMX. The park was just recently built in 2017 by Hunger Skate Park in Bloomington, Indiana. The 11,000-squarefoot area is surrounded by an observation deck and includes many ramps, edges, and props to use. Osborne Park is another large park in New Castle. Opening in 2018, the park will have new ADAaccessible restrooms and playground equipment for ages 2-12. In addition to the football field, basketball courts, and softball diamonds, there are walking trails throughout the park. Located near the downtown is New Castle's Arts Park. This area includes an art gallery walk with a pavilion and gazebo available for rent. Many concerts and public events are hosted in Arts Park by local agencies. Also, the park is a popular venue for weddings and private parties. The New Castle Armory was recently renovated to become a community center. This new community center has an occupancy capacity of 500 making it a great place for events, receptions, concerts, or luncheons. Backing up to the New Castle Armory is Murphey Park. This sculpture garden is known for displaying the Robert Indiana's LOVE sculpture. On the east side of New Castle, Lowe Park provides another location with a playground, open space, and shelters. Even though it may be small, Your Park is filled with beautiful flower beds surrounding a flag pole and monument. A "Welcome to New Castle" greets visitors as they enter into city. Additionally, there are two neighborhood parks in New Castle; Hospital Heights and North Main.

Although located just outside of the New Castle boundary, Henry County Memorial Park is a great asset to the city. The park encompasses over 360 acres of land stretching along Memorial Drive. Inside the park you can find a rustic shelter house, three log







¹ City of New Castle Parks & Pool- Recreation Website 2 Westwood Park Website

Water Features

New Castle's largest water feature is the Big Blue River. The river runs along the city boundary on the west side of New Castle. Because of the Big Blue River, there are parts of New Castle that lays within the flood plain. For the most part, the rest of New Castle is relatively dry. There are a few small water features such as Baker Branch, Mound Run, and Cemetery Run. Baker Branch has a flood plain associated with the water feature. This is located near the southern portion of New Castle, crossing County Road 200 South.

In addition to the river and streams, It is important to locate watersheds. A watershed is an area of land that drains all the streams and rainfall to a common outlet such as a reservoir or any point along a stream channel. There are two large watersheds located in close proximity to New Castle. One of the watersheds encompasses a small portion of the city along with east boundary. The second watershed is to the west of New Castle near Westwood Park and Reservoir.

Other Environmentally Sensitive Areas

Landfills, cleanup sites, and abandoned railroads are all things that should be addressed in an environmental analysis. New Castle has a significant amount of abandoned railroad throughout the city. This can be both a challenge and opportunity in the future. The opportunity would be the railto-trail conversion. On the other hand, railroads are considered a brownfield due to the types of contamination found in the ties, metals, and spills along the corridor. The state has identified six cleanup sites in New Castle, most of them being from heavier uses like Firestone and Chrysler. New Castle does not have a landfill within the city boundaries, but Hayes Landfill is located just south of the border.¹

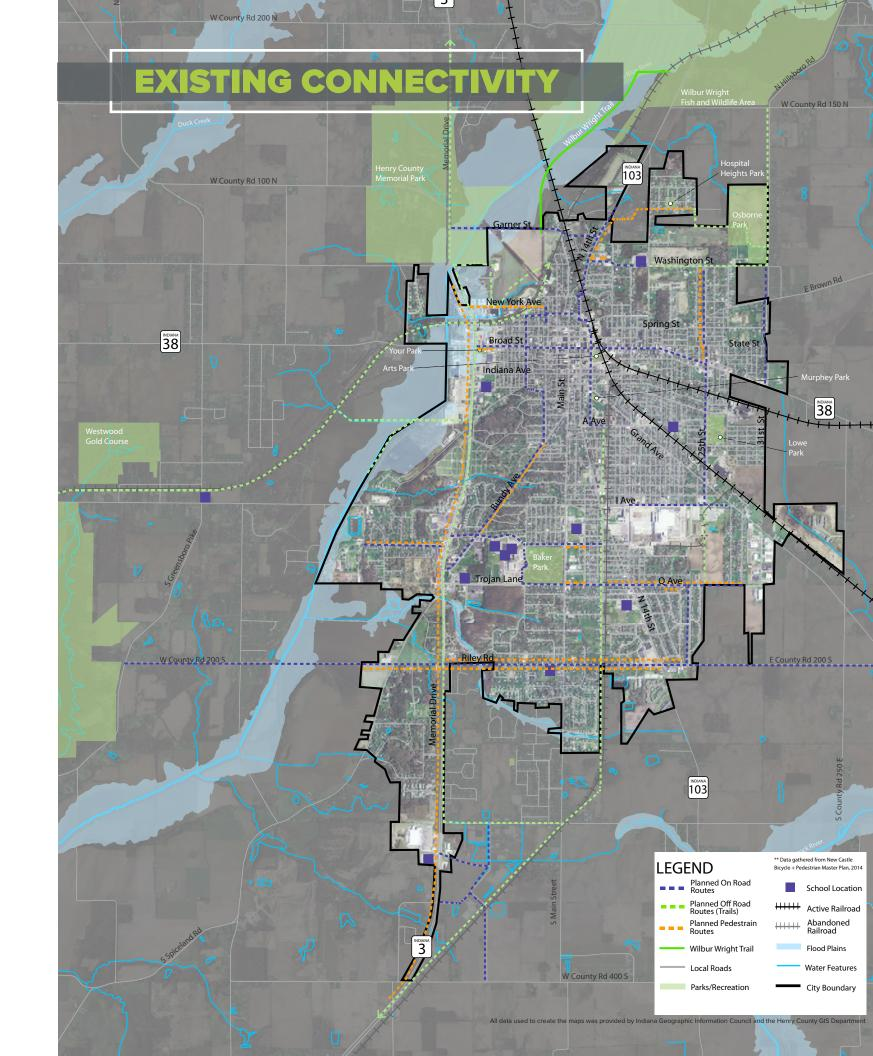
Trails

Starting at the Henry County YMCA off State Road 3, is New Castle's only trail. The Wilbur Wright Trail is a 4-mile paved greenway. The trail runs along parts of the Big Blue River and ends in the Wilbur Wright Fish and Wildlife Area. This area is the only park shown on the map that is managed by Indiana Department of Natural Resources (INDR). Wilbur Wright Fish and Wildlife includes over 1,000 acres of recreation space. It is located just 2 miles north of New Castle.

Located in Henry County, northeast of New Castle, is Summit Lake State Park. This park is managed by the DNR Parks and Reservoirs. The park includes over 2500 acres with a large lake, three boat ramps, a beach bathhouse, campground, and two large shelter houses. Within the park, there are four trails that connect various destinations including the nature trails, campground, and beach.²

In 2014, New Castle completed a Bicycle and Pedestrian Master Plan. The plan included recommendations for future trails, bike routes, and pedestrian routes. Shown on the Bike + Pedestrian Connectivity map are the recommended routes. A portion of the existing conditions analysis will include determining which routes have been completed since 2014. Completing the recommended routes will increase not only the connectivity throughout New Castle but also throughout the county.³

Beginning in early 2018, the City of New Castle has plans to construct a new sidewalk starting at Riley Elementary and continuing along Main Street. Additionally, the city will be working on constructing the Ted Fitzgerald Memorial Trail that will start at Wilbur Wright School, go through Osborne Park, and end at Hillsboro Road.

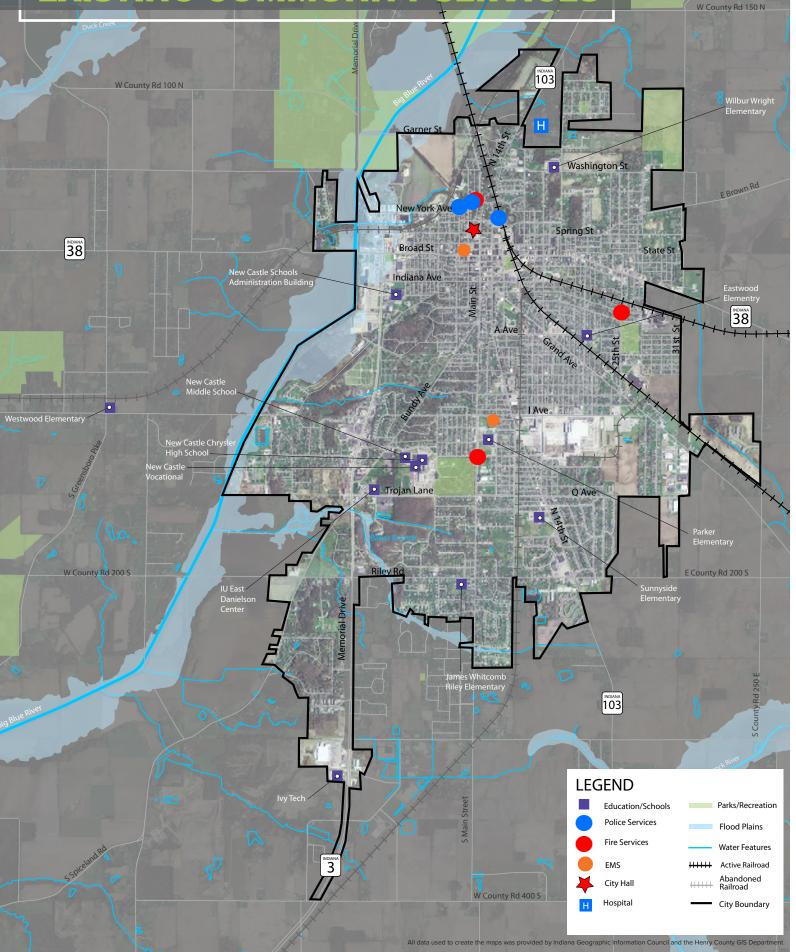


2 Indiana Department of Natural Resources

¹ Indiana Geographic Information Council, Indiana Map

³ City of New Castle, Bike + Pedestrian Master Plan 2014

EXISTING COMMUNITY SERVICES



COMMUNITY SERVICES

Public Safety

The New Castle Fire and Rescue Department include 28 full-time firefighters housed in three different stations around the city. There are nine personnel available during all three shifts; an assistant chief, captain, lieutenant, three engineers, and three

- 312 S Main Street
- 920 S 25th Street

The New Castle Community School Corporation fireground specialists. The three fire station locations includes a total of eight schools throughout the are shown as the red circle on the Community district. There are six elementary schools in which Services map. They are located at: five of them are within the New Castle boundary; 229 N Main Street Sunnyside Elementary, Wilbur Wright Elementary, Parker Elementary, Eastwood Elementary, and Riley Elementary. Westwood Elementary is the only school outside of the city. There is one middle school and The New Castle Police Department is located in one high school located in New Castle that serve City Hall at 227 N Main Street. There are 26 officers the entire community. The New Castle Community assigned to the divisions with one serving as a K-9 School Corporation strives to provide high quality officer. The department operates in three shifts education. For an example, every year the U.S. and each shift has a captain, who serves as the Department of Education recognizes schools based commander, and one lieutenant and one sergeant. on their overall academic excellences. In 2017, Riley All officers are certified as instructors in firearms, Elementary received the award. Additionally, each general studies, canine, defensive tactics, tasers, school offers sports, music, and band programs.³ emergency vehicle operators, and DARE.

A unique asset for education in New Castle is the The Henry County Emergency Medical Service Career Center that provides skill development operates out of New Castle to service the entire opportunities and career exploration for high school county. The staff includes 13 paramedics, 14 basic juniors and seniors. The New Castle Career Center EMT's, and one billing clerk. The service operated offers over 18 programs including cosmetology, on a four shift schedule where each shift includes machine trades, broadcasting, graphic design, three paramedics, one lieutenant, and four EMTs. welding, and many more. Students attend their high The service has 4 State of Indiana-certified ALS school course for half of the day and spend the other ambulances, and two ALS-certified non-transport half completing the three-credit-hour program. There quick response vehicles (QRVs). EMS is available in are eight high schools in the surrounding area that Henry County 24 hours a day, 365 days a year.¹ contribute to the 500 student enrollment. In addition to the various programs offered, the career center is participating in a pilot program for the Governor's There are a few day care and preschool institutions Work Ethic Certification Program. This program that offer early childhood education in New Castle. serves as a tool to help provide a pipeline of skilled With a limited amount of options, it is essential for high school graduates into today's workforce.4

Educational Institutions

New Castle to consider more daycare and early education options for residents. The city has several facilities available including but not limited to:²

- Kids' Corner Preschool
- Building Blocks Day Care
- Renaissance Children Learning Center
- Henry County YMCA

• Firm Foundation

Start

• Agape Learning Center-Inter-local

Community Action Program (ICAP) Head

Ivy Tech Community College offers residents the ability to gain further education in New Castle. Ivy Tech is located on South Memorial Drive and offers nearly 40 degree programs.⁵

¹ City of New Castle Public Safety Website

² New Castle-Henry County Economic Development Corporation Website

³ New Castle Community School Corporation Website

⁴ New Castle Career Center Website

⁵ Ivv Tech East Central Website

Major Employers

According to the New Castle Henry County Economic Development Corporation¹, the top 10 Henry County Employers are:

- Henry Community Health
- New Castle Community Schools •
- Draper, Inc.
- New Castle Correctional Facility
- Boar's Head Provisions Co. Inc. •
- TS Tech Indiana. LLC •
- American Axel Manufacturing •
- Bethany Cares Home
- Henry County Government
- Crown Equipment, Corp. •



COMMUNITY AMENITIES

In addition to community services that are usually essential for a community, New Castle has many different types of amenities. An amenity is defined as a desirable or useful feature or facility of a place. Our analysis grouped the various amenities into the following categories:

Destinations

The destinations identified were places that were unique to New Castle. These types of amenities help create an identity for the city. For example, New Castle has the largest high school fieldhouse and the Basketball Hall of Fame. These destinations support the history and importance of basketball in Indiana. Other destination points include Henry County Saddle Club, New Castle Armory, New Castle Public Library, and the Henry County Art Association.

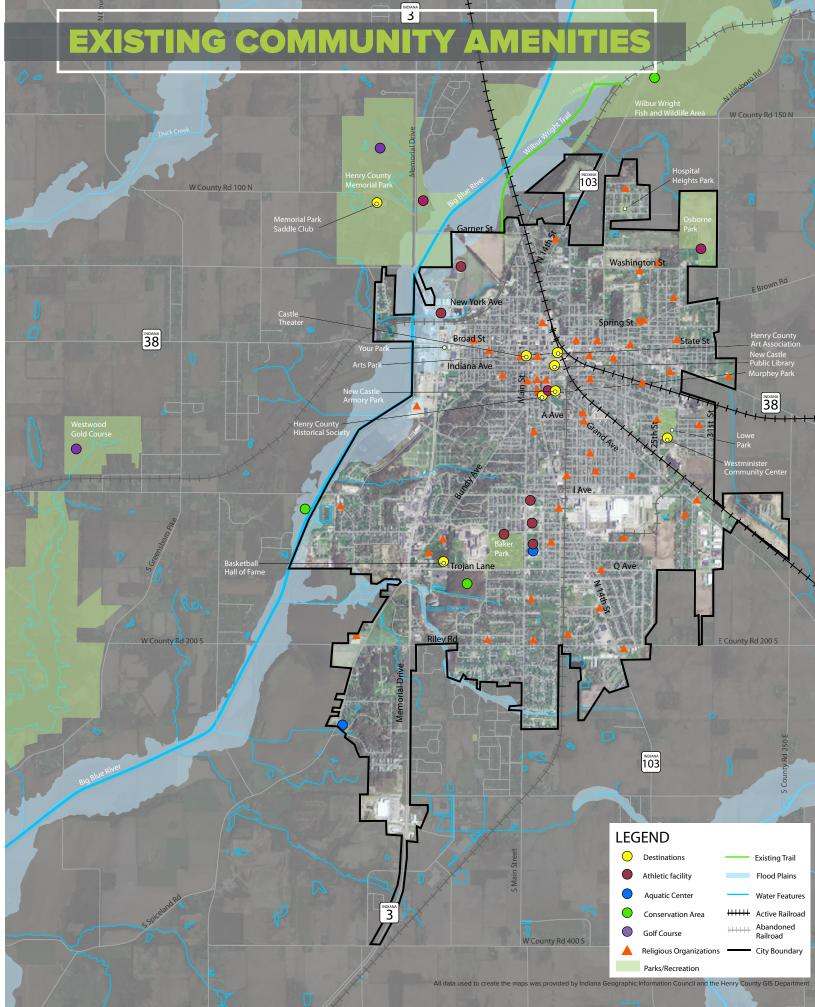
Athletic Facilities

An athletic facility can be anything from a basketball court to a horseshoe pit. There are several athletic facilities throughout New Castle. Fortunately, there is a wide-spread selection of facilities and many locations available throughout New Castle. Many of the athletic facilities are located in or around a park such as Osborne or Baker Park.





1 New Castle-Henry County Economic Development Corporation Website



Aquatic Center

Along with the athletic facilities at Baker Park, there is Henry County's one and only aquatic center in New Castle. Baker Park Aquatic Center offers a zeroentry pool area with spray toys for children. 25-meter lap swim area, and 2 water slides.1

Conservation Areas

There are three wildlife and conservation areas near New Castle. The Red Tail Conservancy is located just outside of city limits. It is privately operated and funded entirely by contributions from individuals, businesses, and foundations. Wilbur Wright Fish and Wildlife area is north of New Castle. The recreational area is operated and maintained by the Indiana Department of Natural Resources. The only conservation area in the city is Trojan Woods. The local schools use the 40-acre area as an outdoor observation laboratory.²

Golf Courses

Although, they are not located directly in New Castle, there are two golf courses in close proximity. Westwood Golf Course offers an 18-hole course, a driving range, a pro shop, and a clubhouse for snacks and events. Located just slightly northwest of New Castle is Memorial Park Golf Course. This public golf course has an 18-hole course and three sets of tee areas for all skill levels.

Religious Institutions

The Community Services analysis map reveals that there are over 50 religious institutions throughout New Castle. These institutions provide residents a place to identify with others of the same beliefs and/ or faith. New Castle's religious institutions include a wide-range of organizations such as Methodist, Baptist, Lutheran, and Christian.³ Many of the organizations such a Foursquare Gospel Church, Christian Love Help Center, Southside Nazarene Church, and more offer additional services like food pantries. Another popular service offered by religious institutions are day care centers. For an example, Agape Learning Center is a Christian-based day care that offers preschool and kindergarten.

1 City of New Castle, Parks - Pool - Concessions









EXISTING UTILITIES

Utility Infrastructure plays a major role in communities. In terms of cellular service, there are three cell towers in Residents need access to high-quality electricity, water, close proximity to the city. The only tower located directly in and sanitary sewage every day. In addition to the essential New Castle is near I Avenue and East Dublin Pike, but there utilities, internet and cell service is not only desirable but is another cell tower just slightly outside of the city boundary necessary for many residents and businesses. Accessibility near State Road 38. The third cell towers is on the other and quality of utility infrastructure can influence the quality side of Westwood. Technology has become an essential of life that is offered in a community. It also can be a part of our everyday life; because of this, New Castle should deciding factor for investors and developers when they are be exploring every opportunity to improve or expand their considering expanding or relocating. For these reasons, it is services.23 important to maintain the existing infrastructure and make recommendations for the future within the comprehensive Water and Sanitary Sewage plan.

Gas and Electric

Henry County REMC and Duke Energy are the suppliers for there are sanitary sewer lines that stray from the roadway electric in and around New Castle. The majority of New Castle patterns and cross into developments. is powered by Duke Energy, leaving only a small portion in Overall, New Castle's water is supplied by ground water that the southwest corner of the city to be powered by Henry is pumped from 13 wells. These wellheads that are clustered County REMC. As shown on the Existing Utilities map, there into three groups in and around New Castle. One cluster are natural gas lines that run along the west side of New is located just outside of New Castle near Memorial Park. Castle. One of the lines runs almost parallel with Memorial The other two are located within the city limits. There is one Drive. In the north, near New York Avenue, there is a small wellhead along the Big Blue River and a clustered group cluster of gas lines that branch off of the line that runs along near the intersection of State Road 38 and Broad Street. An Memorial Drive.¹ aguifer at depths of 90-120 feet provides an adequate source **Broadband and Cell Towers** of high-guality water for New Castle.

The Federal Communications Commission (FCC) is an agency Located along the Big Blue River is New Castle's Wastewater responsible for implementing and enforcing communication Treatment Plant. The facility is a 10 million gallon per day, law and regulations. The Commission oversees radio, Class IV, activated sludge-type Water Pollution Control television, wire, satellite, and cable in the United States. The Department (WPCD). The department provides services website offers a variety of information regarding the access, such as wastewater treatment, maintenance of sanitary and speed, and providers for broadband. storm sewers, and municipal separate storm sewer systems. As of 2016, the FFC considers 8.86% of Henry County's Urban In 2010, the facility was evaluated and improvements were Population to be without broadband access and 27.14% of completed to allow for higher wet weather flow treatment. Henry County's Rural Population to be without broadband The water treatment process begins with aeration and then access. The table below shows the providers in the area moves through eight pressure filters. The disinfection process along with the upload and download speed that have been includes removing iron and minerals and adding chlorine gas identified by the FCC.² that kills disease-causing organisms. Additionally, fluoride is added to the water to help prevent dental cavities for the customers.3


| BROADBAND PROVIDERS | | | | | | |
|---------------------|---|--|--|--|--|--|
| Tech | Down Speed | Up Spee | | | | |
| ADSL | 6 | 1 | | | | |
| ADSL | 24 | 3 | | | | |
| Cable | 150 | 2 | | | | |
| Satellite | 15 | 2 | | | | |
| FTTP | 1000 | 50 | | | | |
| Satellite | 2 | 1.3 | | | | |
| Satellite | 12 | 3 | | | | |
| | Tech ADSL ADSL Cable Satellite FTTP Satellite | TechDown SpeedADSL6ADSL24Cable150Satellite15FTTP1000Satellite2 | | | | |

Henry County Geographic Information System (GIS) data

2 Federal Communication Commission

3 2017 Water Quality Report

For the most part, water and sanitary sewer lines follow the roadway pattern throughout New Castle. In some areas,



² City of New Castle Mini Parks

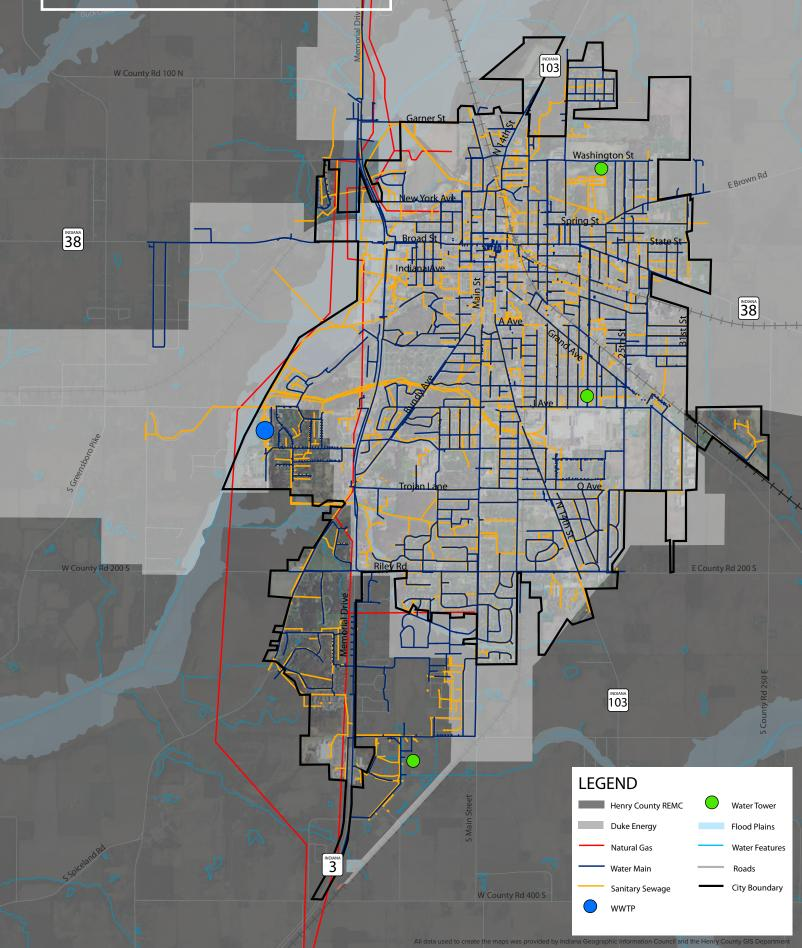
³ Henry County Geographic Information System (GIS) data

EXISTING UTILITIES

W County Rd 150 N

89

NHillsbor



RECOMMENDATIONS

141

THE



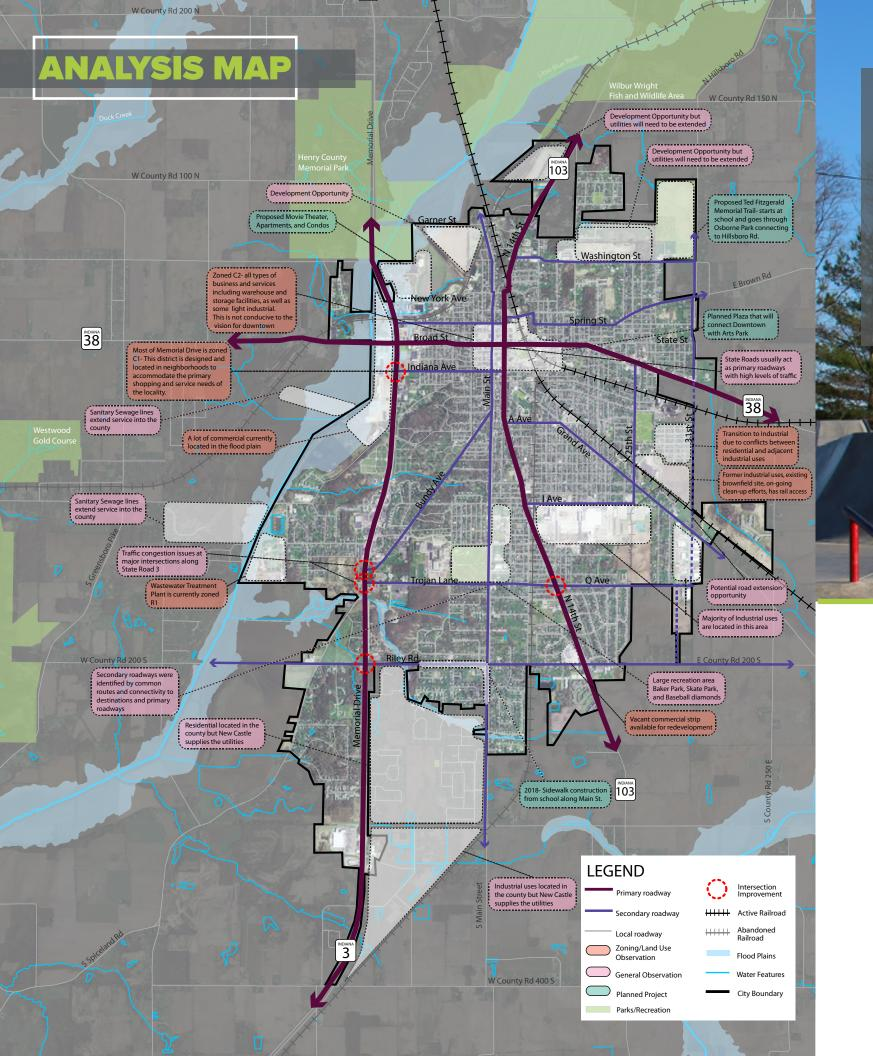
THE ANALYSIS

it was critical for the consulting team to analyze the existing conditions of the community, understand all past planning efforts, learn about the proposed future projects, discuss the wants and needs of the community, and record observations that were made along the way. Each of these tasks informed the analysis map. The purpose of the analysis map is to provide a graphic representation of key findings during the planning process. The key findings shown on the analysis map support and/or influence the recommendations discussed in the plan and illustrated on the Future Land Use and Transportation Map.

Prior to making any recommendations for New Castle, Each call out box is color-coded to make it easier to identify common results. There are three categories;

- **General Observations** These comments are shown on the Analysis Map in pink. These observations were developed mainly from reviewing GIS data and completing a windshield survey of the city.
- Zoning and Land Use Observations These comments are shown on the Analysis Map in red. These observations are restricted to only zoning and land use challenges that were identified by reviewing the existing conditions data,
- **Planned Projects** These comments are shown on the Analysis Map in green and identify significant projects that are under development.

Most of the comments on the Analysis Map have been migrated to the Future Land Use and Transportation Map to service as support or guidance as to why proposed changes were made to each map.



66 NEW CASTLE IS AN EVOLVING COMMUNITY KNOWN FOR ITS COMPASSION, GENEROSITY AND COLLABORATION. WE ARE DEDICATED TO EMBRACING OUR PAST, MAXIMIZING TODAY AND IMPROVING OUR TOMORROW IN ORDER TO ENHANCE OUR QUALITY OF LIFE AND ATTRACT DIVERSE PEOPLE AND THRIVING BUSINESSES



This community vision was created by the Steering Committee members for the purpose of this comprehensive plan update. The community vision is a statement that is unique to the personality and aspirations of the community. In a city that has seen many changes throughout the years, the community vision was designed to strike a balance between embracing the past, maximizing the present, and improving the future in order to create a successful community for people and business. The following goals, objectives, and strategies identified within this plan all strive to help the city achieve this community vision.

GOAL TOPICS

A comprehensive plan is important because it is the overarching plan to outline and guide the community to achieve its future vision. In order to do this, a comprehensive plan must address a wide range of topics that make up a community. These topics become the goals that influence the objectives and strategies within this plan. The goal topics for the City of New Castle Comprehensive Plan include -



LAND USE & DEVELOPMENT



TRANSPORTATION & CONNECTIVITY



INFRASTRUCTURE



HOUSING & NEIGHBORHOODS



ENVIRONMENT & SUSTAINABILITY



COMMUNITY SERVICES & FACILITIES



EDUCATION & WORKFORCE DEVELOPMENT



IDENTITY



DISTRICTS



OBJECTIVE STATEMENTS

The Objective Statements are an important step in establishing a better understanding for the more detailed strategies mentioned later within this plan.

The objective statements are policy objectives related to each of the nine previously mentioned Goal Topics. These objective statements are aspirational in order to guide the community toward its future Goals and overall Community Vision. They were created using a variety of data and input. The main sources used when crafting these statements include -

- Past planning documents from the community
- Conclusions from the Analysis Map
- Input from the Vision and Values Online Survey
- Input from the Steering Committee
- Input from the various Stakeholder Groups
- Input from the Public Workshop Event

As a community, we should all strive to achieve these objective statements in order ot achieve our vision.

EXAMPLE GOAL & OBJECTIVE PAGE

GOAL TOPIC Goal Statement

Objective Statements

Goal Related Images



LAND USE & DEVELOPMENT

Encourage orderly and responsible development to promote the health, safety, and quality of life of residents in New Castle while continuing to diversify the local economy and development/redevelopment opportunities.

OBJECTIVE STATEMENTS

- Organize appropriate land uses to meet lowand high-density uses while providing quality places to live, work, and play.
- Establish a land use pattern that supports the stability of existing residential neighborhoods.
- Support commercial, office, and industrial land use mix to provide a diversified tax base.
- Support existing land uses and mitigate conflicting land use patterns.
- Promote revitalization and residential infill within current boundaries of infrastructure and urbanized areas.
- Focus new growth at strategic locations that are part of economic development strategies and/or initiatives.
- Coordinate future land uses with changes in transportation, community facilities and utility infrastructure.
- Improve the county's collective ability to deliver attractive sites for development and redevelopment.

- Enhance the character and identity of the physical environment through the creation of district-specific design guidelines related to scale, form, massing, and connectivity.
- Allow for developments that are compact with convenient access to jobs, services, and amenities, while limiting those that are not.
- Promote mixed-use developments in the downtown urban center, special districts, and along primary or secondary thoroughfares where appropriate.
- Promote neighborhood commercial-type developments in the downtown.
- Support commercial development and redevelopment in established commercial districts.
- Support changes to the zoning code to encourage development and redevelopment and remove barriers to implementing the community vision.

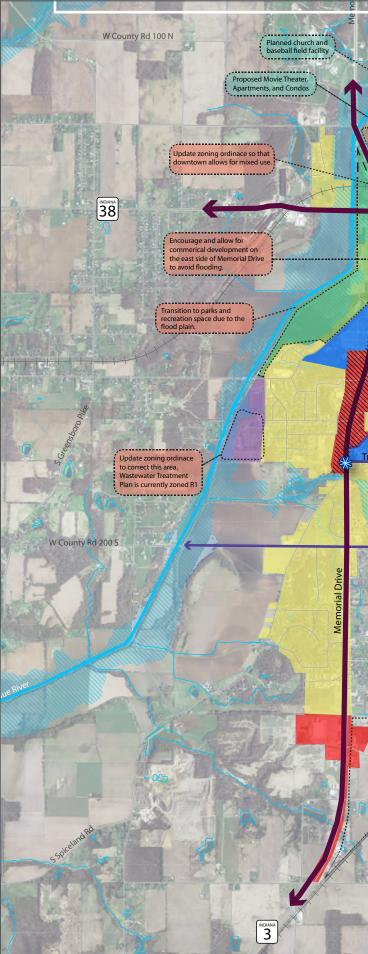
Example Photos:

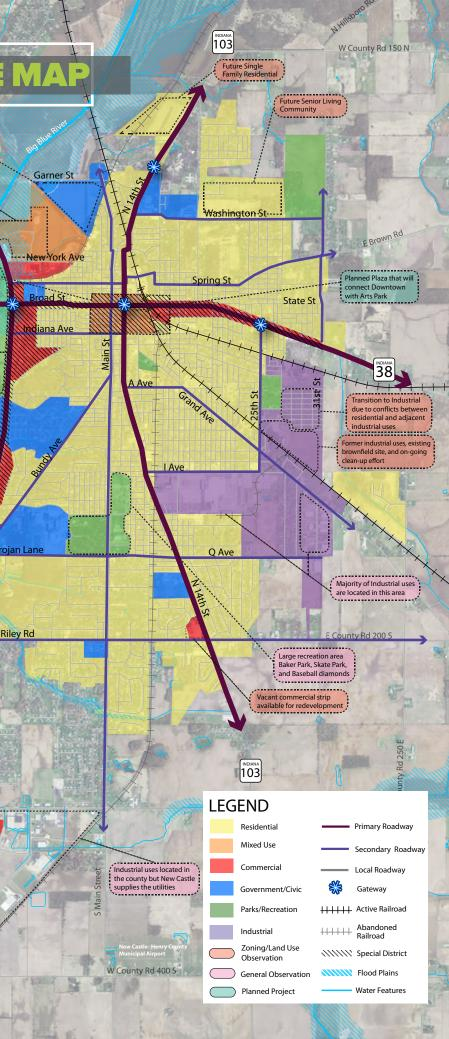






FUTURE LAND USE MAP







TRANSPORTATION & CONNECTIVITY

Enhance connections throughout the city for improved safety, function, and efficiency for all modes of transportation including vehicular, rail, air, bicycle, and pedestrian networks.

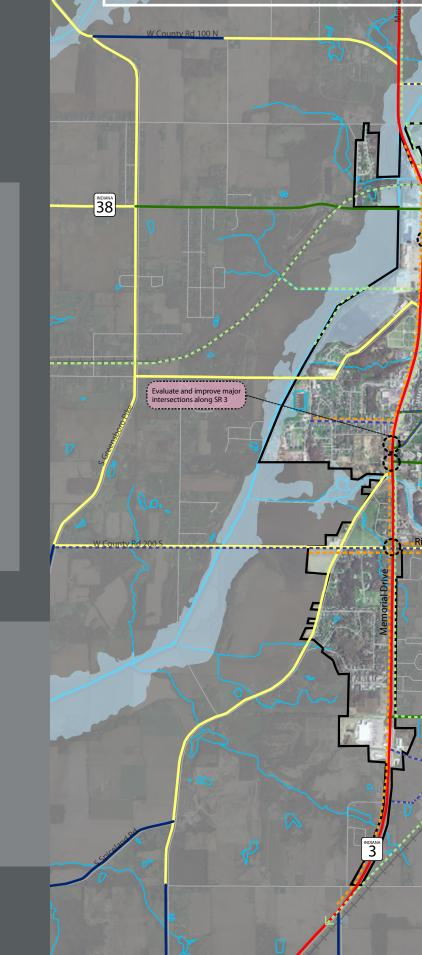
- Enhance and maintain an efficient transportation system using a hierarchy of transportation facilities and intersections.
- Coordinate an integrated system of vehicular, rail, air, pedestrian, and bicycle networks.
- Provide improved mobility through New Castle along key corridors.
- Utilize context-sensitive solutions to create roadways that are compatible with their physical environment and adjacent land uses.
- Coordinate the transportation network with appropriate land use development strategies.
- Coordinate with federal and state government regarding regional transportation projects like SR 3 Corridor improvements, airport improvements, or railroad improvements or

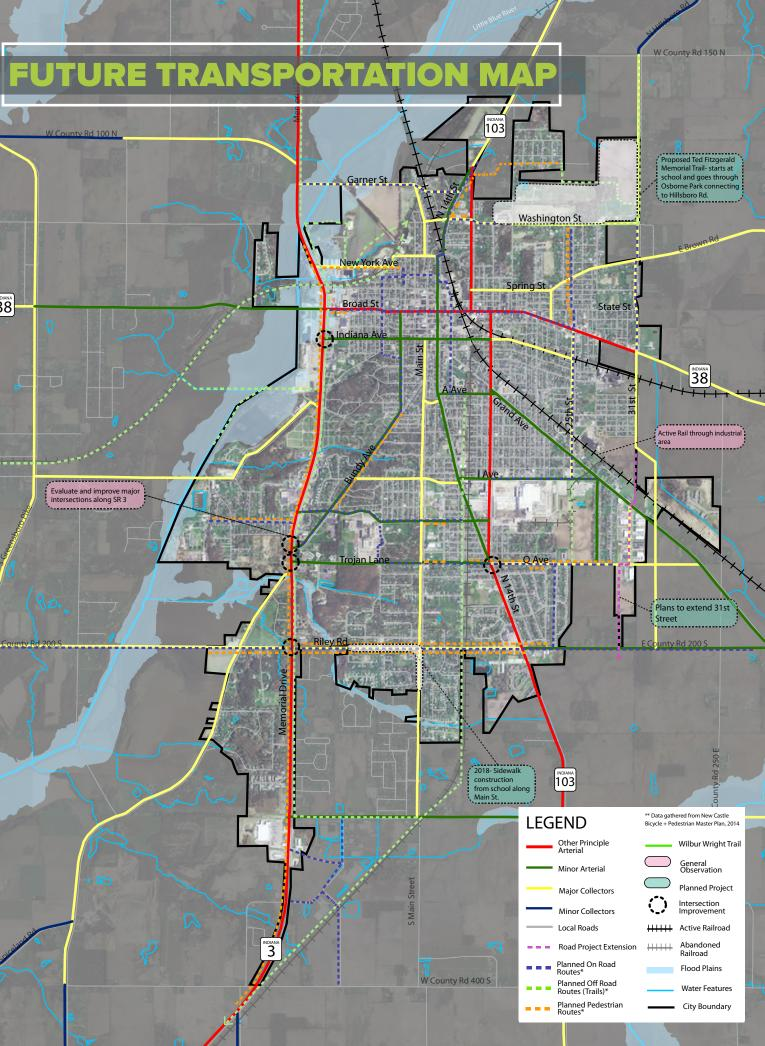
- Maintain and implement the current Bicycle and Pedestrian Master Plan for implementation and phasing.
- Leverage the use of the rail network to support the local economy and economic development efforts.
- Ensure accessibility for police, fire, emergency, and school vehicles.
- Propose improvements for the intersections identified on the future land use and transportation map.
- Coordinate, communicate, and cooperate with funding agencies as it relates to completing transportation/utility improvements within project limits where possible.













UTILITY **INFRASTRUCTURE**

Ensure high-quality, efficient, and effective utility infrastructure to address the needs of both existing and future residents and businesses and protect natural resources.

Encourage the development of quality, affordable housing for residents of all income levels, while ensuring the livability of existing housing in existing neighborhoods.

- Maintain a high level of service for all infrastructure through continuous monitoring and evaluation.
- Improve or replace failing or deficient water, sewer system, and stormwater infrastructure.
- Remove local barriers to the installation, expansion or upgrading of broadband throughout the city.
- Coordinate utility infrastructure extensions with land use, growth, and economic development
- Protect the groundwater resources to maintain the integrity of the water supplies (municipal
- Encourage and facilitate the individual use of stormwater management tools.

- Establish opportunities for coordination and communication among all water, sewer, electric, gas, and broadband providers to ensure efficient and cost-effective expansion.
- Engage in capital improvement planning to identify long-term utility projects and priorities.
- Establish policies and standards related to alternative energy.
- Ensure that all applicable land use and subdivision control regulations are an accurate reflection of the need to effectively deliver sustainable utility infrastructure.
- Coordinate, communicate, and cooperate with funding agencies as it relates to completing transportation/utility improvements within project limits where possible.

- Foster safe, connected, and livable neighborhoods.
- Accommodate all housing types and densities.
- Encourage and support home ownership.
- Create opportunities for life-long residency (young professionals, young adults, families, and senior adults)
- Refine and enforce local ordinances and permit processes to encourage quality neighborhoods.











NEW CASTLE, INDIANA COMPREHENSIVE PLAN

HOUSING & NEIGHBORHOODS



- Develop neighborhoods that are connected and supported by all necessary infrastructure.
- Redevelop neighborhoods and utilize infill in locations where necessary infrastructure, community services, and facilities exist.
- Modify local policies and regulations to accommodate housing developments and individual housing units suitable for an elderly population, and to the extent that they are different, for low-income residents.







ENVIRONMENT & SUSTAINABILITY

Promote preservation of environmentally sensitive areas and ecosystems and increase conservation of air, water, and land resources in order to keep and maintain the natural features, resources, and character of the community.

Ensure accessible, high-quality, efficient, and effective public amenities and community services to address the needs of both existing and future residents at all stages of life.

- Reduce the risk of flood damage now and in the future by: restricting (re)development in the 100-year floodplain; expressly prohibiting (re) development in the 100-year floodway.
- Allow for both active and passive recreational opportunities within the 100-year floodplain where desirable.
- Prevent contaminants from reaching levels that present a risk to people's health and maintain a safe and adequate drinking water supply.

- Minimize conflicts between development and the natural environment.
- Protect, connect, and restore natural areas, including wood lots, wetlands, floodplains, and other ecologically sensitive areas.
- Improve and maintain air quality.

- Maintain a high level of service for all community facilities through continuous monitoring and evaluation (medical, police,
- Maintain and strengthen north-south and emergency responders can move about the city with relative ease.
- Provide quick and efficient emergency response from the time dispatch is called to the time emergency responders arrive on
- Coordinate with all service providers to establish policies and infrastructure to communicate effectively and continue to work as a team.











COMMUNITY SERVICES & FACILITIES



- Provide open space and recreation opportunities for current and future residents.
- Develop a trail system that connects education, recreation, cultural amenities, regional destinations, and regional trails.
- Support facilities and programming that enhance and promote park, recreation, and cultural destinations.
- Support programming and encourage collaboration to address local health and wellness issues.





EDUCATION & WORKFORCE DEVELOPMENT

Create and support an environment that provides educational opportunities for lifelong learning and workforce opportunities that provide financially satisfying and intellectually satisfying employment to support a robust local economy.

OBJECTIVE STATEMENTS

- Establish an integrated approach to support post-secondary education.
- Allow for the incorporation of life skills course in school curriculum and training programs.
- Continue to support college credit courses in school curriculum and training programs.
- Support and encourage collaboration between educational institutions, local employers, and local workforce development partners to create opportunities for students.
- Promote and enhance local career pathways strategy or strategies that can offer continued training to advance a worker's skills, pay, and future employment opportunities over time.
- Provide high-quality early childhood development and Pre-K childcare options for residents.
- Support growth of existing businesses and attract new high-quality business opportunities that create jobs and wealth for residents.

COMMUNICATION & IDENTITY

Encourage orderly and responsible development to promote the health, safety, and quality of life of residents in New Castle while continuing to diversify the local economy and opportunities.

OBJECTIVE STATEMENTS

- Create a brand, identity, and environment that serves residents, visitors, and potential future partners and residents.
- Encourage and promote arts and culture throughout the community.
- Celebrate and grow local events and activities.
- Utilize the built environment to create a sense of place and identity.
- Preserve, enhance, and celebrate the local history of New Castle.

Example Photos:







Example Photos:







- Strengthen the digital presence, brand, and identity of New Castle.
- Create a media relations and marketing plan for regional city promotion.
- Employ the use of best practices in the creation, branding, and maintenance of each gateway, and give careful consideration to the need for wayfinding.
- Support and promote key points of interest to residents and visitors.



SPECIAL DISTRICTS

Encourage orderly and responsible development to promote the health, safety, and quality of life of residents in New Castle while continuing to diversify the local economy and opportunities.

- Provide safe and efficient access and connectivity to and within the special districts.
- Utilize unique environmental aesthetics and branding within overall brand to distinguish between districts.
- Encourage a mix of uses in the downtown core to create a pedestrian-focused environment, a live-work-play environment, and a vibrant heart of the community.
- Strengthen housing, retail, and demographic diversity in downtown.
- Identify and preserve historically significant features in downtown.

- Promote infill and redevelopment in
- Support the retention and addition of anchors to drive activity to the downtown.
- Explore creative funding opportunities and partners for housing and commercial projects in downtown.
- Balance the need to redevelop areas with a number of vacant, abandoned, or underutilized properties, with the desire to expand the developed area.



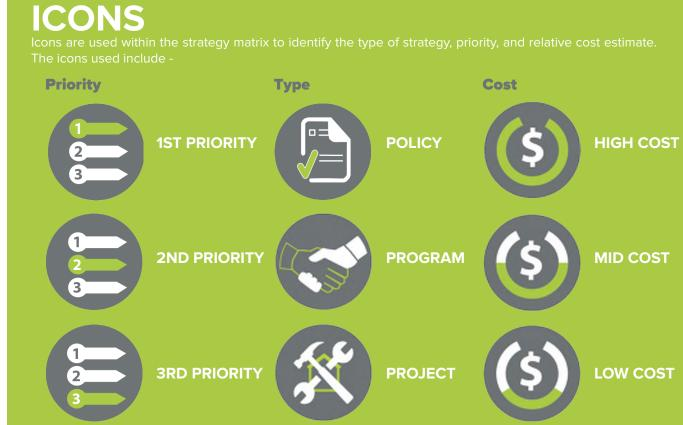




STRATEGIES

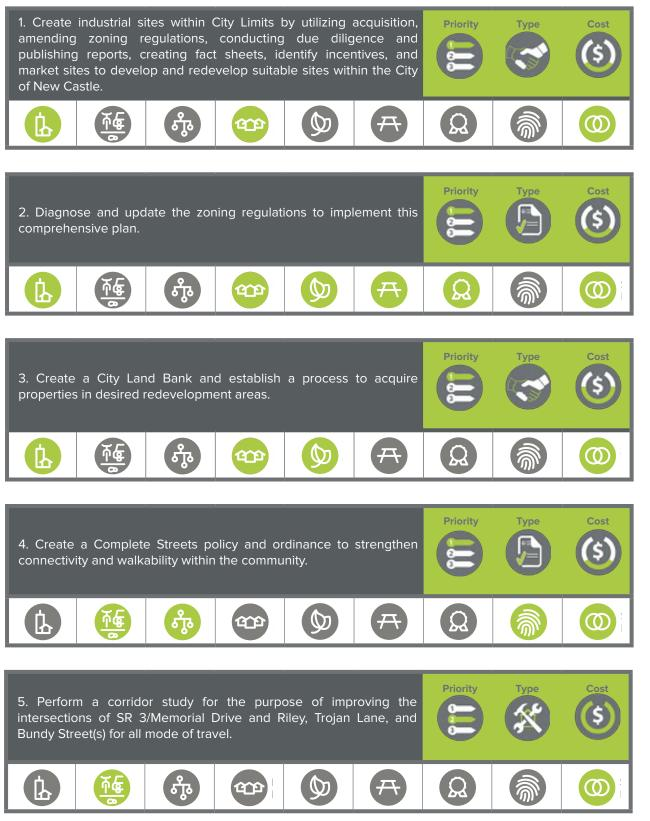
While the objective statements are created to Unlike the goal topics and objective statements, the support the goal topics and the vision through policy, strategies do not follow the same linear progression. the strategies are used to implement the objective At the detailed strategy level, it is likely that one statements. Breaking down the community vision can strategy may influence multiple goal topics. Because provide recommendations that encourage action. of this, the strategies within this plan have been separated from the goal topics and objective Furthermore, the recommendations can include detailed strategies that help answer the questions statements into a strategy matrix. who? where? when? and how? The strategies listed within this plan were created using multiple sources EXAMPLE STRATEGY TABLE of data and input. The main sources used to craft these strategies include -

- Unfinished/unimplemented strategies from past planning documents
- Input from the Online Vision and Values Public Survey
- Input from the Public Workshop Event
- Input from the Steering Committee Members
- Input from the various Stakeholder Groups
- Professional recommendations from demographic, mapping, and site analysis





STRATEGIES





7. Create an asset management plan for each utility system (water, sewer, and stormwater) to identify and prioritize utility infrastructure related projects.

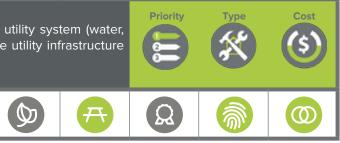






(re)development.





Priority 11. Utilize social media, websites, and other digital communications Ś to connect community to government news, programs, events, and project updates. ត្រឹ Ŧ Ω \bigcirc \bigcirc ന്ന



13. Identify gaps and priorities to ensure that existing and future segments of the city's trail system connects to and provide access between the following types of destinations: schools, community centers, commercial shopping areas, government facilities, healthcare campuses, and parks, and residential neighborhoods.



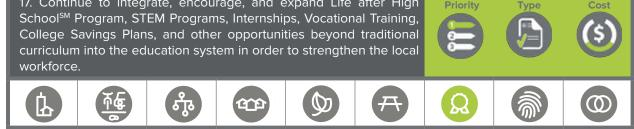




support within the community.

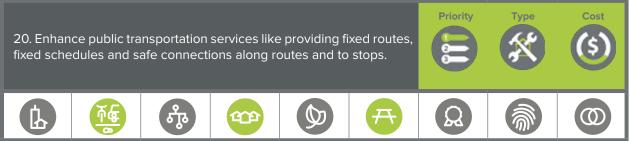


workforce.









Priority

Priority 21. Create a unique identity for the Northside defining the district, utilizing wayfrinding signage, and promoting and marketing the medical businesses within the district. Ø <u>Ť</u> ഷ്ട്ര Ŧ \bigcirc ണ 占



23. Collaborate with community services and facilities, such as HOPE Initiative, ICAP, Henry County Hospital, Henry County YMCA, Schools, Churches, Senior Centers, EDC, Main Street, Chamber of Commerce, Henry County Convention and Visitors Bureau, and more in order to better disseminate news and information throughout the community.



Cost

Ś



Priority Cost 0-24. Study the 31st Street Extension to better understand the potential impacts to the overall transportation system and design the corridor accordingly. **M** $[\mathcal{A}]$ \bigcirc എം (\mathfrak{D}) ন্টু 0



rail access at the former Firestone Factory site.



27. Study and create marketing graphics to illustrate potential uses for the Payne Village Shopping Center – Former Marsh Store.



28. Explore communication technology resources for all emergency responders to ensure practical and efficient working relationships during emergency situations.









CRITICAL PATH STRATEGIES

achieving the vision and goals set forth by this plan. All of previous strategies within this plan include: the strategies are important but the critical path strategies are actions that should be initiated and completed first. The critical path strategies are a combination of short- • Create a City Land Bank and establish a process to term projects that can create momentum and near-term progress for the community and committee members while others are long-term projects that may require a longer timeframe to complete but that are integral to achieving the community vision.

Critical path strategies are the most essential strategies in The critical path strategies identified from the list of

- Diagnose and update the zoning regulations to • implement this comprehensive plan.
- acquire properties in desired redevelopment areas.
- Create a Complete Streets policy and ordinance to strengthen connectivity and walkability within the community.
- Develop policies for downtown related to housing • and mixed-use (re)development.
- Utilize social media, websites, and other digital communications to connect community to government news, programs, events, and project updates.
- Increase code enforcement activities to adequately • enforce local regulations to ensure clean, safe, quality neighborhoods and commercial areas.
- Complete a Public Art Master Plan to identify and prioritize additional sculptures, murals, streetscape amenities and other creative public art pieces.
- Enhance public transportation services like providing fixed routes, fixed schedules and safe connections along routes and to stops.



comprehensive plan.



Action Item(s)

2a. Develop and issue a Request for Information (RFI) (or team of consultants) to assist in the developme updates to the City's Unified Development Ordina updated UDO is expected to:

- implement the Comprehensive Plan,
- eliminate the need for variances that are remove barriers to development,
- clarify and streamline process and proced Appeals and Plan Commission,
- address specific changes as it relates to n zoning districts, introduce mixed-use distr restrictions, increase residential densities, in floodplain, streamline permitting proces enforcement, reduce known land use con areas to transition from one land use cate











| | Responsible Party/ Parties | Resources |
|---|--|--|
|) to select a consultant ent and adoption of ance (the UDO. The | City Plan Commission BZA EDC | Professional Planning/ Zoning Expert |
| continuously granted, | Main Street Chamber of Commerce | |
| dures of Board of Zoning | Commerce | |
| number and type of cricts, relax parking s, restrict development esses, enhance code nflicts, and allow for egory to another | | |





3. Create a City Land Bank and establish a process to acquire properties in desired redevelopment areas.





| Action Item(s) | Responsible Party/ Parties | Resources |
|--|--|------------------------|
| 3a. Study the benefits and legality of establishing a land bank. | CityCity Attorney | Land Bank Attorney/ |
| 3b. Develop an ordinance to outline the land bank process. Use the following links as resources https://iga.in.gov/static-documents/3/8/f/4/38f4e3f7/SB0232.05.ENRH.pdf https://www.hudexchange.info/resources/documents/LandBankingBasics.pdf https://www.hudexchange.info/resources/documents/LandBankAuthoritiesGuideforCreationandOperation.pdf https://www.smartgrowthamerica.org/app/legacy/documents/sga_statepolicy_toolkit.pdf | Planning Department Housing Authority | Professional |
| 3c. Formally adopt the land bank through the City Council. Develop an ordinance to establish the Land Bank. | | |

Action Item(s)

- 4a. Develop and adopt an ordinance to establish a Coprogram to guide infrastructure investment that su transportation.
 4b. Create a Complete Street Master Plan/Alternative implement the Complete Streets Policy
 4c. Review development proposals and rezonings aga ordinance to comply with connectivity goals and be
- 4d. Prioritize and incorporate improvements in the Ma Transportation Plan











4. Create a Complete Streets policy and ordinance to strengthen connectivity and walkability within the community.



| | Responsible Party/ Parties | Resources |
|---|---|--|
| Complete Streets policy/ supports all modes of | City,EDC,Main StreetChamber of | State Department of Health, Professional |
| e Transportation Plan to | Commerce | Planning/ Landscape Architecture Consultant |
| gainst the policy and best practices. | | |
| aster Plan/Alternative | | |





10. Develop policies for downtown related to housing and mixed use (re)development.



| Action Item(s) | Responsible Party/ Parties | Resources |
|--|---|--|
| 10a. Define Downtown Boundary 10b. Develop and adopt a mixed-use downtown zoning district in order to achieve the desired vision and developments for downtown as part of overall zoning update or as a separate process. | City Main Street EDC Chamber of Commerce | Professional Planning/ Landscape Architecture Consultant |
| 10c. Pursue additional phases and funding to the Downtown Façade Program to continue to incentivize downtown property owners to renovate and redevelop unique structures for both residential and non-residential uses. | | |
| 10d. Identify priority buildings downtown for upper-story rehab, determine funding resources and position for obtaining resources, incentives, tax credits, etc. | | |
| 10e. Update Downtown Revitalization Plan | | |
| 10f. Publish and promote policies, programs, and incentives | | |

and project updates.



Action Item(s)

- 11a. Create a Communications and Marketing Plan to ad website, and all communications.
- 11b. Make sure all current ordinances, meeting minutes, contact information is up-to-date on the website for departments.
- 11c. Develop an interactive community calendar
- 11d. Modify and update city website to fit overall brandir established in the Communication and Marketing PI

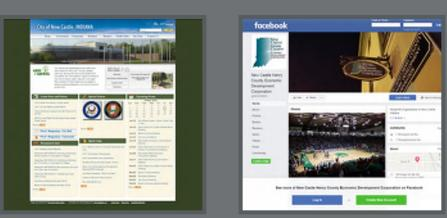
11e. Continue to maintain and update all social media p



















11. Utilize social media, websites, and other digital communications to connect community to government news, programs, events,



| | Responsible Party/ Parties | Resources |
|--|--|---------------------------|
| ddress branding, logo, | CityMain Street | Consultant, New Castle |
| s, codes, plans, and r all government | EDC Chamber of Commerce | Visitor Bureau |
| ing design that is Plan. | | |
| pages and apps. | | |













15. Increase code enforcement activities to adequately enforce local regulations to ensure clean, safe, quality neighborhoods and commercial areas.

Æ



18. Complete a Public Art Master Plan to identify and prioritize additional sculptures, murals, streetscape amenities and other creative public art pieces.



| Action Item(s) | Responsible Party/ Parties | Resources |
|--|---|--|
| 15a. Study and amend code enforcement policies and ordinances related to: notice procedures evaluate fees for permits related to maintenance evaluate procedures of BZA and Plan Commission | City Plan Commission BZA | Professional Planning Consultant |
| 15b. Evaluate staffing and responsibilities against policies and ordinances and explore staffing and responsibilities of a building commissioner | | |
| 15c. Create a schedule for focused enforcement by neighborhood and publish and communicate map and schedule. Publish and communicate policies and tools for cleanup and compliance to community residents. | | |

Action Item(s)

18a. Explore and identify a funding source for a Public

18b. Develop and issue a Request for Information (RFI) (or team of consultants) to assist in the development a Art Master Plan to include:

- Identify locations for potential public art
- Identify appropriate styles of public art
- Identify potential funding and resources of
- Network and collaborate with local artists
- Develop a sense of community identity

18c. Upon completion and adoption, explore implement action items identified in master plan.















| | Responsible Party/ Parties | Resources |
|---|--|---|
| : Art Master Plan | CityMain Street | Professional Planning/ |
| l) to select a consultant and adoption of a Public of public art s and organizations | EDC Chamber of Commerce Tourism/ Visitors Bureau | Landscape Architecture Consultant, Indiana Arts Commission, Indiana Office of Tourism Development |
| entation funding for | | |





ኯ፝፞ቒ







Q

20. Enhance public transportation services like providing fixed routes, fixed schedules and safe connections along routes and to stops.



| Action Item(s) | Responsible Party/ Parties | Resources |
|--|---|--|
| 20a. Identify areas of New Castle without access to public transportation and the most appropriate destinations/locations for additional bus stops. | CityNew Castle Community | Professional Transportation Planning |
| 20b. Develop and adopt a Public Transportation System Master Plan that focuses on: Policies routes and schedules fares and pricing partnerships and funding sources implementation plan | Transit • Schools • EDC | Consultant |
| 20c. Integrate the master plan with pedestrian and bicycle improvements and overall capital improvement plan | | |



NEW CASTLE, INDIANA COMPREHENSIVE PLAN

APPENDIX

u

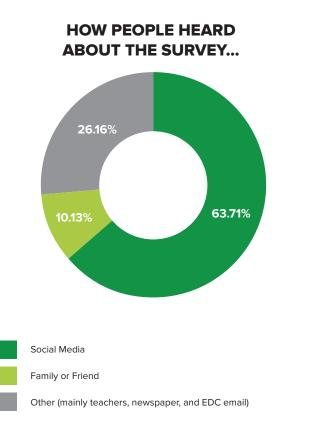


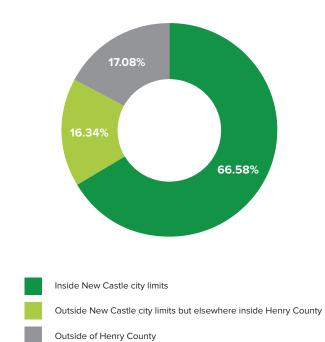
NEW CASTLE, INDIANA COMPREHENSIVE PLAN

CITY OF **NEW CASTLE COMPREHENSIVE PLAN**

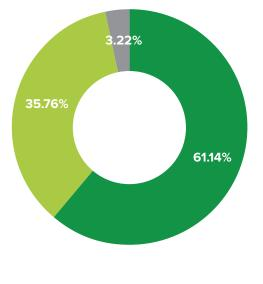
ONLINE SURVEY RESULTS

470 TOTAL PARTICIPANTS

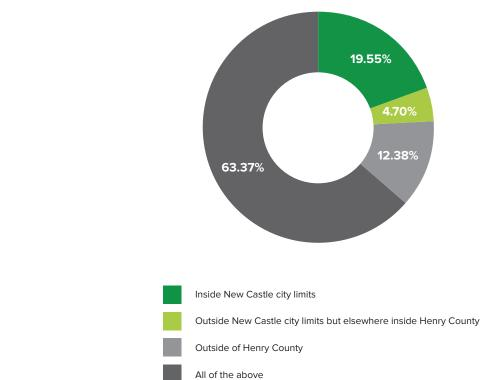




WHERE DO YOU LIVE?



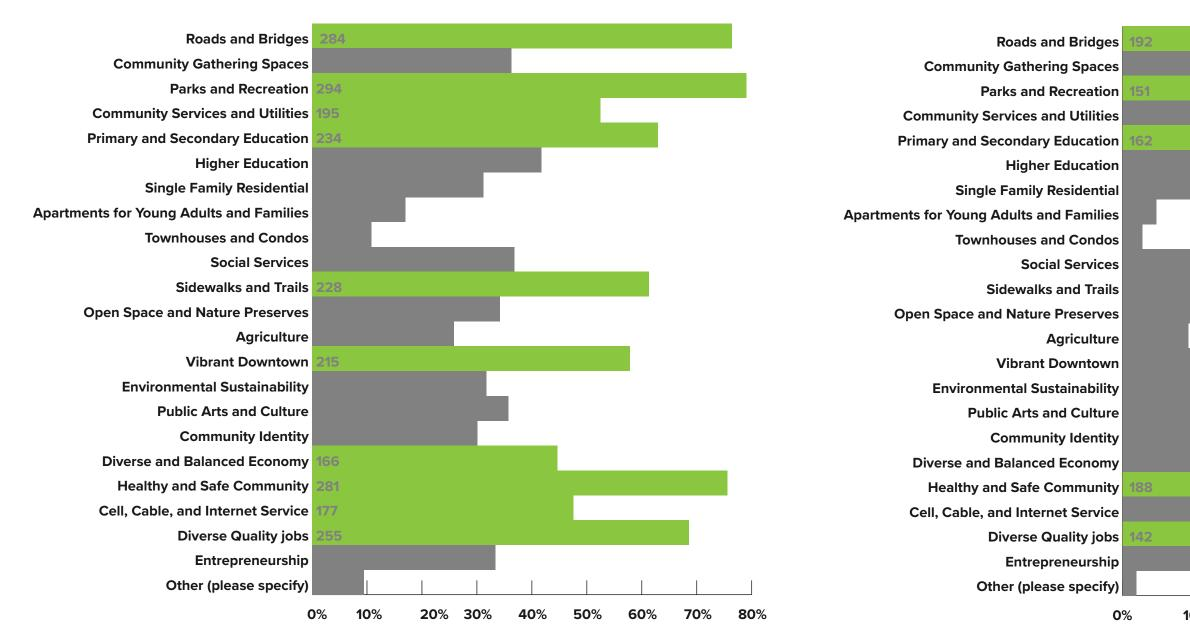
Inside New Castle city limits Outside New Castle city limits but elsewhere inside Henry County Outside of Henry County



WHERE DO YOU WORK?

WHERE DO YOU PLAY?

TOP 10 COMMUNITY VALUES



TOP **5** COMMUNITY VALUES

| _ | | |
|---|--|--|
| | | |
| | | |
| | | |
| | | |
| | | |
| | | |
| | | |
| | | |

WHAT I LOVE ABOUT NEW CASTLE...

quiet trails living eparkfriendly excitement e dedicated ChristmasWalk etbeautv neiahborhood cruise-in's busin elone calm hospita country VouthProS Possibility willouveniet 15101 come eas teachers affordability fami

- HOME
- COMMUNITY
- LOCATION
 - PARKS
- HISTORICAL

• FIELDHOUSE • COMMUNITY HOME TOWN • BELONGING • DOWNTOWN

WE HAVE THE **BEST**...





I HAVE TO TELL YOU ABOUT ...

• PARKS TROJAN MARCHING BAND ARTS ASSOCIATION VOLUNTEERING • FIELDHOUSE

WE HAVE A WORLD CLASS...



- FIELDHOUSE
- HALL OF FAME
- SKATE PARK
 - LIBRARY
- SCHOOLS

I BET YOU DIDN'T KNOW...

MusicProgram **WilburWright** MarchingBand WestwoodLake AgingPopulation **CloudgateSculptureSteelPlates** UnifiedTrackTeam **CatherineWinters ArtsPark VocationalProgram** AmericanBeautyRose DogPark HistoricalMuseum GreatChoirDepartment (S StateChampionships HistoricNeighborhood TamSOptimistClub 1e^{SleddingHill} factories Hospital HeadStart **TAILS**Visitors **FiberOpticInternet** Kell-FrenchPiano **OvercrowdedJails SmallBusinesses ElChilePoblanos** EarlyBirdDiner RaintreeCounty RobertIndiana HuntingRange MemorialPark WaterSupply DrugProblem BIGGEST FIELDHOUSE

BluegrassMusicians VolunteerOpportunities IndoorPercussionEnsemble WinningestWrestlingCoach PrimoOneofLargestPrivatePrisonsinAmerica Care Courier-Times Gr Mr.Basketball RoseCity skatepark SteveAlford DowntownRevitalization DrainageIssues

• HALL OF FAME LIBRARY PROGRAMS GREAT PARKS TRAILS

WE ARE THE BEST AT...

PEOPLE FROM EVERYWHERE COME HERE FOR...



- WORKING TOGETHER
- COMING TOGETHER
- DOING THE MOST
 - SUPPORTING
- COMMUNITY INVOLVEMENT

• HALL OF FAME • FIELDHOUSE HORSE SHOWS • PARKS • FIREWORKS

MY WISH FOR NEW CASTLE IS...



Restaurants Hang-outSpots Encouragement CitizenInput **MoneyForSchools** PublicTrashCans providers **CheaperApartments** BikeTrails UnsubsidizedHousing donuts TransparentLeadership Service American-ownedEmployers **UnionJobs** Tourists YoungPeople **SmallerFactories** DevelopmentAlongI-70 PreschoolOptions **S**FamilyEntertainment PublicAttractions RespectForOurHistory CommunityPlaces **TeenagerActivities** ElderlyServices CommunityEvents PO SkilledTradeTraining StudentJobs Down **AddictPrograms** ElectronicStore EducatedPeople ClothinaStores RepairedSidewalks DowntownBusinessesYouthActivities CodeEnforcement HelpForKidsInNeed PublicTransit LivingWage **Doctors** Groceries HealthyFoodRestaurants People Off-RoadVehicleArea **FreeLaundryService** LowIncomeHousing PublicArt NameBrandHotels Non-NCNatives **ActiveParks MovieTheater**

- BETTER JOBS
- MORE JOBS
- DOWNTOWN BUSINESSES
 - NICER ROADS
- VIBRANT DOWNTOWN

WE NEED MORE OF...

COMMUNICATION
CAREERS
SHOPPING
DOWNTOWN BUSINESSES

WE NEED NEW...

WE NEED TO FIX...







OuterDriveDrainage HousingCrisis Downtown InvestmentAttitude UnemploymentRate CityGovernment Communication OldBuildings RoadFlooding

BandRoom GovernmentCorruption CountyRoads

• JOBS

- DOWNTOWN BUSINESSES
 - SMALL STORES
 - RESTAURANTS
 - SIDEWALKS

PublicTransportation

OurCommunity

 SIDEWALKS ROADS NEIGHBORHOODS DRUG PROBLEM POVERTY



BikeTrails PublicImage

Bigotry OurReputation AbandonedHomes Infrastructure SchoolPlayground ConstructionTime RecyclingProgram TrafficLightTiming

Schools Parks **ParkEquipment EDC**

WE NEED LESS OF...



DividingIssues GovernmentEmployees TaxRaises NewMedicalBuildingsskateparks 'Good-old-boy"Politics WindFarmTalk Parks FocusOnCol DowntownFocus WaterBillFees 🥒 itoplightsOnIndiana CellphoneStores EntryLevelJobs OfficeSpace WastefulSpending **Pocket-parks** LowIncomeHousing ullvina Vandalism Povertv CareerPoliticians Drug-relatedCrime egati RoadConstruction EmptyParkingLots e4-way-stops GasStations LifetimeResidents **e** AbandonedBuildings SubsidizedHousing LiquorStores&Bars housingOverlappingCommittees Talking

Police publicity Schools Groceries iournalists **SportsClubOpportunities** At-RiskYouthSolutions PlaygroundEquipment **LibrarySecurity** MovieTheater **Bike-lanes**

Healthcare SnowRemoval ParkRestrooms **EntrepreneurPrograms** GradeschoolMaintenance InfrastructureMaintenance CommunityGardens&OrchardsHousing ent^{Politicians} HangoutSpots **ICP** Recreation Income RetailStores SeniorHousina **BuildingCodeEnforcement** Road AttitudesAboutChange CommunityInvolvement **SchoolAdministration DaycareOptions** PublicTransportation **Opportunities** InternetConnectivity Cooperation VocationalTraining **BusinessIncentives EMS&FirefighterPay** WorkoutFacilities GatewayAppearance ConstructionTeams HostingFacilities **SchoolFacilities**

FundManagement TrashService Technology **Hospitals Sidewalks** Marketing

 RESTAURANTS COMMUNICATION • ROADS PARK MAINTENANCE ENTERTAINMENT

- ILLEGAL DRUGS
 - FAST FOOD
 - NEGATIVITY
- JUNKY YARDS
 - CRITICISM

WE NEED BETTER...


WE NEED TO REPLACE...





ROADS

- PARK EQUIPMENT
- RUN-DOWN BUILDINGS
 - SIDEWALKS
 - OLD ATTITUDES



WE NEED TO GET BETTER AT...

 CREATING JOBS PREVENTING DRUG USE PROMOTING NEW CASTLE • ACCEPTING CHANGE COMMUNICATION

WE NEED TO **DO SOMETHING ABOUT...**



- DRUGS
- ROADS
- CRIME
- JOBS
- POVERTY

• THE FUTURE PROMOTING NEW CASTLE COMMUNITY APPEARANCE • JOBS FIXING ROADS

WE NEED TO THINK ABOUT...





111

CITY OF **NEW CASTLE** COMPREHENSIVE PLAN

12.12.17 PUBLIC WORKSHOP RESULTS

NEW CASTLE, INDIANA COMPREHENSIVE PLAN

NEW CASTLE OMPREHENSIVE PLAN

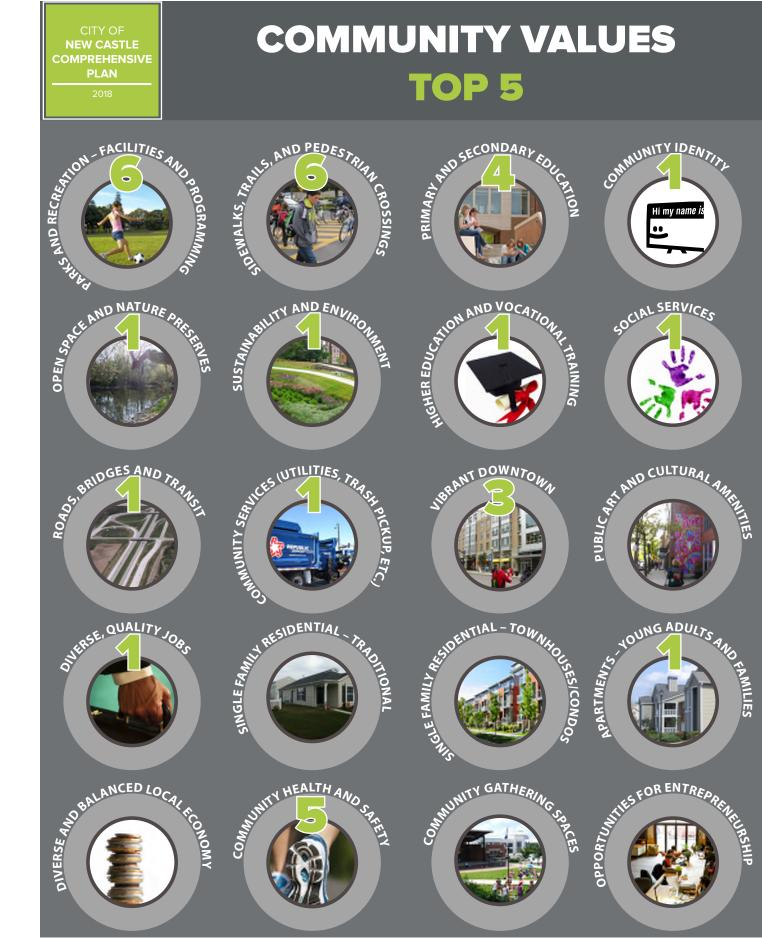
VISION STATEMENT

"New Castle is an evolving community known for its compassion, generosity, and collaboration. New Castle is dedicated to providing a healthy lifestyle, improving our identity, and preserving our history in order to enhance the quality of life and attract diverse people and thriving businesses."

| THE VISION STATEMENT | I AGREE | I DISAGREE |
|--|---------|---|
| is proactive. | 4 | We have lost too many downtown buildings to decay. |
| reflects our community values. | 4 | Ordinances need to be followed and enforced |
| is inspirational. | 4 | |
| is realistically attainable. | 5 | |
| creates a competitive edge for the community. | 3 | |
| requires innovative local governance, organizational collaborations, and partnerships. | 4 | |
| requires the community to embrace change. | 6 | |

Thoughts/Comments:

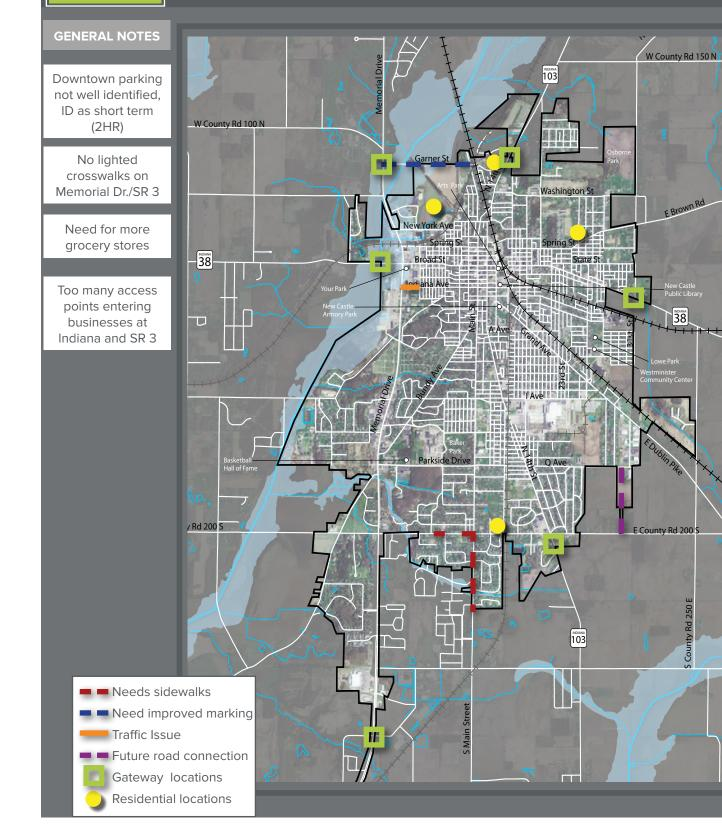
I want this statement to be more concise. I do agree with it - but needs to be shorter.



NEW CASTLE, INDIANA COMPREHENSIVE PLAN



MAPPING EXERCISE



LAND USE & DEVELOPMENT

GOAL: Encourage orderly and responsible development to promote the health, safety, and quality of life of residents in New Castle while continuing to diversify the local economy and development opportunities.

| OBJECTIVE STATEMENTS | I AGREE | I DISAGREE |
|--|---------|--|
| Organize appropriate land uses to meet low and high density uses while providing quality places to live, work, and play. | 6 | |
| Establish land use patterns that support the stability of existing residential neighborhoods. | 6 | |
| Support a commercial, office, and industrial land use mix in order to provide a diversified tax base. | 6 | |
| Support existing land uses and mitigate conflicting land use patterns. | 6 | |
| Promote revitalization and infill within current infrastructure boundaries and the urbanized area. | 6 | |
| Focus new growth at strategic locations that are consistent with economic development strategy or initiatives. | 5 | |
| Coordinate future land uses with changes in transportation, community facilities, and utility infrastructure. | 6 | |
| Enhance the character and identity of the physical environment through the creation of district specific design guidelines related to scale, form, massing, and connectivity. | 5 | |
| Allow for developments that are compact with convenient access to jobs, services, and amenities, while limiting those that are not. | 5 | |
| Seek out areas for new mixed-use developments in downtown urban centers, and along primary or secondary thoroughfares. | 5 | |
| New neighborhood or community commercial developments should be limited to the downtown area. | 1 | Not limited to downtown - Shouldn't be just downtown - We have a city in need - not just a few blocks "downtown" - |
| Improve the county's collective ability to deliver "shovel-ready" sites for (re)development. | 6 | |

በመ

TRANSPORTATION & CONNECTIVITY

GOAL: Enhance connections throughout the city for improved safety, function, and efficiency for all modes of transportation including vehicular, rail, air, bicycle, and pedestrian networks.

| OBJECTIVE STATEMENTS | I AGREE | I DISAGREE |
|---|---------|---|
| Enhance and maintain an efficient transportation system using a hierarchy of transportation facilities and intersections. | 6 | |
| Coordinate an integrated system of vehicular, rail, air, pedestrian, and bicycle networks. | 7 | |
| Provide improved mobility through New Castle along key corridors. | 6 | |
| Utilize context-sensitive design principles to create roadways that are compatible with their physical environment and adjacent land uses. | 5 | |
| Coordinate the transportation network with appropriate land use development strategies. | 5 | |
| Coordinate with federal, state, and local government regarding regional transportation projects like SR 3 Corridor improvements, airport improvements, or railroad improvements or abandonments. | 5 | |
| Utilize the Bicycle and Pedestrian Master Plan for implementation and phasing. | 9 | |
| Enhance utilization of the rail network to support local economy and economic development efforts. | 2 | How can be control rail unless we build bridges? |
| Ensure accessibility for police, fire, emergency, and school vehicles. | 5 | |
| Ensure that existing and future segments of the city's trail system(s) connect to and provide access between the following types of destinations: schools, community centers, commercial shopping areas, government facilities, healthcare campuses, and parks, and residential neighborhoods. | 7 | |
| Propose improvements for the intersections identified on the future land use and transportation map. | 4 | |



GOAL: Ensure high-quality efficient, and effective utility infrastructure to address the needs of both existing and future residents and protect natural resources

OBJECTIVE STATEMENTS...

| Maintain a high level of service for all infrastructure through continuous monitoring and evaluation. |
|--|
| Improve or replace failing or deficient water, sanitary sewer and stormwater infrastructure. |
| Remove local barriers to the installation, expansion or upgrading of broadband throughout the city. |
| Coordinate utility infrastructure extensions with land use, growth, and economic development policies. |
| Protect the groundwater resources to maintain the integrity of the water supplies (municipal and individual wells). |
| Establish opportunities for coordination and communication among all water, sewer, electric, gas, and broadband providers to ensure efficient and cost-effective expansion. |
| Encourage and facilitate the individual use of stormwater management tools. |
| Engage in capital improvement planning to identify long-term utility projects and priorities. |
| Establish policies and standards related to alternative energy. |
| Ensure that all applicable land use and subdivision control regulations are an accurate reflection of the need to effectively deliver sustainable utility infrastructure. |

UTILITY INFRASTRUCTURE

| I AGREE | I DISAGREE |
|---------|------------|
| 4 | |
| 4 | |
| 4 | |
| 4 | |
| 4 | |
| 4 | |
| 4 | |
| 5 | |
| 4 | |
| 4 | |



HOUSING & NEIGHBORHOODS

GOAL: Encourage the development of quality, affordable housing for residents of all income levels, while ensuring the livability of existing housing in existing neighborhoods.

| OBJECTIVE STATEMENTS | I AGREE | I DISAGREE |
|--|---------|------------|
| Create safe, connected, and livable neighborhoods. | 8 | |
| Provide housing type and density diversity. | 5 | |
| Encourage and support home ownership. | 7 | |
| Create opportunities for life-long residency (young professionals, young adults, young families, families, senior adults). | 8 | |
| Refine ordinances, code enforcement, and permit processes to encourage quality neighborhoods. | 7 | |
| Adequately staff and fund code enforcement activities. | 5 | |
| Develop neighborhoods that are connected and supported by all necessary infrastructure. | 7 | |
| Redevelop neighborhoods and utilize infill in locations where necessary infrastructure, community services, and facilities exist. | 5 | |
| Modify local policies and regulations to accommodate housing developments and individual housing units suitable for an elderly population and low-income residents. | 6 | |



ENVIRONMENT & SUSTAINABILITY

GOAL: Promote preservation of sensitive areas and systems and increase conservation of air, water, and land resources keep and maintain the natural features, resources and character of the community.

| OBJECTIVE STATEMENTS | I AGREE | I DISAGREE |
|---|---------|------------|
| Develop a system of trails that connect education, recreation, cultural amenities, regional destinations and other regional trials. | 8 | |
| Reduce the risk of flood damage now and in the future by restricting (re)development in the 100-year floodplain. | 7 | |
| Allow for both active and passive recreational opportunities within the 100-year floodplain where desirable. | 6 | |
| Prevent contaminants from reaching levels that present a risk to people's health and maintain a safe and adequate drinking water supply. | 7 | |
| Protect scenic view sheds and rural character. | 6 | |
| Minimize conflicts between development and the natural environment. | 6 | |
| Protect, connect, and restore natural areas, including wood lots, wetlands, floodplains and other ecologically sensitive areas. | 5 | |
| Improve and maintain air quality. | 6 | |



COMMUNITY SERVICES & FACILITIES

GOAL: Ensure accessible, high-quality, efficient, and effective public facilities and services, and community support services, to address the needs of both existing and future residents at all stages of life.

| OBJECTIVE STATEMENTS | I AGREE | I DISAGREE |
|--|---------|--|
| Maintain a high level of service for all community facilities through continuous monitoring and evaluation (medical, police, fire facilities). | 7 | |
| Establish an integrated approach to support school system to support various 'after high school paths'. | 7 | |
| Determine future needs for open space and recreation. | 6 | |
| Adequately fund each taxing agency so that they have the resources they need to, at a minimum, maintain and operate existing facilities and programs. | 6 | - Agree, but after maintaining and fully developing existing open space and recreation - |
| Maintain and strengthen roadway networks to ensure that emergency responders can move about the county with relative ease. | 7 | |
| A community that ensures an easy construction process to site, permit, license, and construct dependent care facilities and early childhood learning centers. | 8 | |
| A community that provides quick and efficient emergency response from the time dispatch is called to the time emergency responders arrive on location. | 7 | |
| A community that enhances existing park and recreation destinations. | 7 | |



EDUCATION & WORKFORCE DEVELOPMENT

GOAL: Create and support an environment that provides educational opportunities for lifelong learning and workforce opportunities that provide financially satisfying and intellectually satisfying employment.

| OBJECTIVE STATEMENTS | I AGREE | I DISAGREE |
|---|---------|----------------------------------|
| Establish an integrated approach to support post- secondary education. | 7 | - I think we already have this - |
| Allow for the incorporation of life skills course and college credit course in school curriculum and training programs. | 6 | |
| Integrate Life after High SchoolSM Program, STEM Programs, and College Savings Plans into the education system. | 7 | |
| Support and encourage collaboration between educational institutions, local employers, and local workforce development partners to create opportunities for students. | 6 | |
| Promote and enhance local career pathways strategy or strategies that can offer continued training to advance a worker's skills, pay, and future employment opportunities over time. | 6 | |
| Reduce or remove (local) barriers to siting, permitting, licensing, or constructing early childhood learning establishments. | 7 | |
| Provide high-quality early childhood development and Pre-K childcare options for residents. | 9 | |
| Support growth of existing businesses and attract new high-quality business opportunities that create jobs and wealth for residents. | 7 | |



IDENTITY & COMMUNICATION

GOAL: Create a community brand and identity for New Castle to promote a true community image for citizens, businesses, and visitors and utilize marketing and outreach to communicate progress between and among governmental and nongovernmental groups.

| OBJECTIVE STATEMENTS | I AGREE | I DISAGREE |
|--|-------------|---|
| Create a brand, identity, and environment that serves residents, visitors and potential future partners and residents. | 6 | |
| Encourage and promote arts and culture throughout the community. | 8 | |
| Celebrate and grow local events and activities. | 7 | |
| Utilize the built environment to create a sense of place and identity. | 6 | |
| Preserve, enhance and celebrate the local history of New Castle. | 7 | - But not at the expense of "now" and "future" - |
| Strengthen the digital presence, brand, and identity of New Castle. | 6 | |
| Employ the use of best practices in the maintenance and branding of gateways and community wayfinding. | 7 | |
| Support and promote key points of interest to residents and visitors. | 8 | |
| Did we forget something? | Enhance tra | ining of code enforcement |



SPECIAL DISTRICTS

GOAL: Create special districts that are harmonious with current land uses, encourages future uses and supports the small-town charm of New Castle while creating a unique sense of place that supports the community vision.

OBJECTIVE STATEMENTS...

| Provide safe and efficient access and connectivity to and within the special districts. |
|--|
| Utilize unique environmental aesthetics and branding within overall brand to distinguish between districts. |
| Create a mixed use downtown district. |
| Strengthen housing, retail and demographic diversity in downtown. |
| Identify and preserve historically significant features in downtown. |
| Promote infill, adaptive reuse, and redevelopmen in downtown. |
| Explore creative funding opportunities and partners for housing and commercial projects in downtown. |
| Balance the need to redevelop areas with a number of vacant, abandoned, or underutilized properties with the desire to expand the developed area. |

| I AGREE | I DISAGREE |
|---------|------------|
| 7 | |
| 6 | |
| 8 | |
| 7 | |
| 7 | |
| 6 | |
| 6 | |
| 8 | |

Reduce both the number and severity of land use conflicts in both the developed and undeveloped parts of the county.



HENRY COUNTY **COMPREHENSIVE PLAN**

80

WELCOME HOME

The Henry County Comprehensive Plan was created in late 2017. The plan identifies policy objectives and strategies for the county. As the county seat, the City of New Castle recognizes the direct relationship that many of these strategies have with the city. Because of this, strategy pages from the Henry County Comprehensive Plan have been included in this appendix. Strategies that have a direct relationship with the City of New Castle have been highlighted and marked with a "NC" icon. The city can play a role in implementing this shared strategies by -

- Replacing "Henry County" as "New Castle" to make it their own. •
- Replacing "City Centers" as "New Castle" to make it their own.
- Supporting the county to accomplish the strategy.
- Partnering with the county and other local organizations to accomplish the strategy.

- 1. Develop and adopt a new agricultural zoning district and exclusively zone so as to preserve much of the county's prime agricultural land.
- 2. Use agricultural land, parks, and opens spaces, and natural features to buffer prime agricultural land from non-agricultural land.
- 3. Amend all applicable development standard regulations to require a minimum distance and treatment (e.g., landscaped buffer) between the farm and non-farm uses, residential and non-residential uses, and environmentally sensitive areas and all other land uses.
- 4. Revisit both the definitions, zoning district classifications, and the zoning district standards for their ability to distinguish and govern the following manufacturing uses, or their performance: heavy, medium, light, hazardous, and food production (animal and human) manufacturing.
- Establish an environmentally sensitive areas overlay district and standards for the county's riparian corridors, and initiate commission-sponsored rezonings for the county's critical natural environments and resources.
- 6. Develop and maintain an inventory of key community assets to be considered as a part of the (re) development process.
- 7. Periodically review the WECS ordinance to make sure that it reflects the best available data in regards to the siting and regulating of wind energy conversion systems in Henry County.

STRATEGY

8. Develop and adopt an ordinance for the siting and regulation of solar energy conversion systems in Henry County.



NEW CASTLE. INDIANA COMPREHENSIVE PLAN

NC

STRATEGY

Expand housing and transportation options, and social networks, to meet the changing needs of older residents.

∰ **∰**

Action Steps



- Ensure that local land use regulations and building codes will allow for a variety of house types suitable for an older or aging population, including accessory dwelling units such as "granny flats," which are a part of a house made into self-contained accommodations suitable for an elderly member of the family that resides in the main house.
- 2. Identify the most desirable housing types for seniors in Henry County, evaluate the current supply of desirable housing types, and identify areas for the potential development of the types of housing that older residents want.
- 3. Allow for the clustering of senior living facilities, especially near healthcare intuitions.
- 4. Allow for mixed-use developments near housing developments geared toward the older population and vice versa.
- 5. Write visitability design standards for all new singlefamily, detached housing units to include accessibility features that make it possible for most people to visit another home.
- 6. Design and construct all future public facilities (and infrastructure) using universal design standards so that the composition can be accessed, understood, and used to the greatest extent possible by all

people regardless of their age, size, ability, or disability.



See also "Residential Use" and "Mixed-Use"


Increase the County's capacity to properly administer and enforce local zoning and building regulations

- Employ at least one professional staff member dedicated solely to enforcing Henry County's land use regulations and building code.
- 2. Ensure that zoning district standards are updated to accurately reflect and allow for the various land use categories described throughout this plan.
- 3 Revise the enforcement and administration sections of the county's existing zoning and subdivision control ordinance(s) to include the following: docketing of an enforcement case on the Plan Commission agenda; notice to adjacent property owners; and legal notices.
- Create and distribute a flyer that explains the County's new policies and procedures as it relates to zoning code enforcement, and if necessary, building code enforcement.
- Clearly define the local procedures for various 5 actions, including: building a house, rezoning, building in a floodplain, making improvements in a wellhead protection area, among others. Make these available for the general public both in hard copy and electronically (i.e., flowcharts and checklists).
- 6. Institutionalize a countywide system of checks and balances for all applicable development review procedures and processes.

HENRY COUNTY







NEW CASTLE. INDIANA COMPREHENSIVE PLAN

Make use of the excess capacity present in existing infrastructure, assets, or services, and foster opportunities for a thriving shared economy throughout the county



Action Steps

- Ensure that the local land use regulations allow for urban gardens and neighborhood produce sales.
- 2. Expressly permit uses such as shared offices and salon suites in all commercial and mixed-use zoning districts.
- 3. Adopt policies, procedures, and regulations that expressly permit uses intended for, or that would otherwise accommodate, the "sharing economy," including such businesses as Airbnb, Uber, Lyft, makerspaces, and shared working places.
- 4. Ensure that the local land use regulations allow for the establishment and operation of one or more commercial kitchens.
- 5. Consider updating local land use regulations to permit accessory dwelling units, by right, in one or more residential districts, and any mixed-use district.
- 6. Within the area around the I-70/SR 109 interchange (and in the event that it moves forward, the I-70/SR 103 interchange), plan for and allow for a phasing in of a commuter parking lot(s) and related infrastructure to accommodate commuters and further assist in maintaining the level of service currently afforded by the I-70 corridor through Henry County.
- 7. Study the feasibility of an intermodal yard in one of the areas designated for intensive industrial use.



STRATEGY

Improve and enhance the county's natural environments, while preserving and protecting Henry County's surface water features, groundwater resources, and wildlife habitats.



Require the preservation of existing riparian corridors around tributaries and streams, while encouraging the establishment of riparian corridors where missing.

- 2. Establish and protect a series of wildlife corridors capable of boosting the biodiversity of the county's plant and animal species.
- 3. Improve the floodplain mapping and regulations, response and warning processes, dissemination of public information, and other efforts to reduce flood damage to increase the community's standing in the Community Rating System.
- 4. Increase flood protections by revising the applicable flood protection ordinances to: raise the freeboard factor, and require compensatory storage at a rate of 1:1, or greater, to offset any loss of flood-storage capacity and ensure that the 100-year floodplain's capacity to store flood waters is not diminished over time.
- 5. Develop, adopt, and publish alternative stormwater standards.
- 6. Review the capacity of the county drainage systems for its ability to handle future development; and in areas where it cannot, upgrade and enhance the county system, local systems, or both.
- 7. Study the feasibility of a septic system elimination program.
- 8. Adopt and enforce a countywide wellhead protection overlay district and standards that address the one-, five- and ten-year time of travel, revising the list of permitted uses in each overlay district accordingly.





9. Create public awareness and general knowledge about the importance of wellhead protection for maintaining an adequate and safe water supply in Henry County.



Re-establish and then grow the local workforce in conjunction with local education, dependent care, and economic development efforts.



Action Steps

- Explore "last dollar" scholarship programs for all county high school graduates
- 2. Study the current local option income tax (LIT) rate and allotment to better provide for economic development purposes, such as infrastructure, access to early childhood education and childcare, enhancing the Revolving Loan Fund and/or Deal Closing Fund.
- 3. Use the strong and emerging industry clusters to form a series of industry-specific roundtables and foster both formal and information communications throughout each year. NC)

Partner with all school corporations to increase opportunities to expose middle-schoolers and high-schoolers to: local government and elected offices; Junior Chamber of Commerce, youth sub-committee for the Henry County Plan Commission and/or Henry County Council.

5. Continue the support of the ACT Work Ready Program

Reinvest in the county's existing residential neighborhoods.



- Adapt elements of form-based zoning regulations to create a residential infill toolkit/guidelines that specify the appropriate building types and site design principles to be applied.
- 2. Amend the county's zoning ordinance to include the "missing middle" housing types, including: attached single-family residential, duplexes, triplexes, quads, apartment buildings, live-work units, and accessory dwelling units; and then revise the district standards to allow more of these housing types to occur in more districts, by right.
- 3. Amend all applicable zoning and subdivision control ordinances to allow convenience commercial in more districts, by right; adopting specific use standards as necessary to mitigate any potential impacts to surrounding residents.
- 4. Establish a set of context-sensitive solutions for infill development, such as how best to replicate street frontage characteristics, continue the established rhythm of development along the street, minimize contrasts in scale, and integrate off-street parking.
- 5. Conduct a housing conditions analysis.
- 6. Conduct a sidewalk conditions analysis in each incorporated municipality.
- 7. Continue working with the Indiana Brownfields Program to identify and secure technical and financial assistance opportunities for brownfield remediation.
- 8. Monitor the availability of county tax sale properties and purchase strategic parcels for economic development and redevelopment opportunities.





Action Steps

- 9. Work with the New Castle Housing Authority to increase their capacity to offer subsidized housing.
- 10. Explore opportunities to attract more market-rate apartments
- 11. Continue to offer grants to homeowners who need to make improvements to their primary residence, and extend it beyond the City of New Castle.



Assist law enforcement and emergency responders by ensuring that the built environment contributes to, rather than detracts from, efforts to their efforts to protect and serve the Henry County community.

Action Steps

- 1. Revise the local building code to include barns in the unsafe building regulations.
- 2. Work with the county health department to revise the unsafe structures ordinance to include language and requirements for barns and homes where methamphetamines have been shown to have been produced; impaired structures.
- Adapt the principles and strategies of the state's Safe Routes to Schools program and identify both infrastructure and non-infrastructure improvements that can be made in all five school districts: Blue River Valley Schools, Charles A. Beard Memorial School Corporation, New Castle Community Schools, Shenandoah School Corporation, and South Henry School Corporation.
- 4. Adapt the principles and strategies of Crime Prevention through Environmental Design (CPTED), a multidisciplinary approach to alter the physical design of a community for the purposes of deterring crime, in updates to local zoning and subdivision control regulations, specifically in areas where there are opportunities to:

- 5. Maintain and enhance the natural surveillance of the community by allowing for the placement of physical features, activities, and people in such a way as to maximize the visibility of the space and its users.
- 6. Create or extend "territorial reinforcement" through the use of buildings, fences, pavements, signs, lighting, landscaping, or some combination thereof, to convey that a particular space belongs to someone who cares for it.
- 7. Control access and clearly differentiate between public and private property through careful placement of entrances and exits, eliminating design features that provide access to roofs or upper levels, and use visual cues to communicate how users might move through the space.
- 8. Ask that the criminal justice reform task force study issues and opportunities related to drugs and addition, mental illness, mass incarceration, repeat offenders, the arresting process, re-entry, among others, prior to siting, designing, or constructing a new jail facility.
- 9. Explore the establishment of fire service territories to further improve the County's collective ability to protect and serve area residences and businesses.

STRATEGY

Ensure that all administrative processes, procedures, and regulations continue to reflect the vision and values of the larger Henry County community.





- Modernize all applicable zoning ordinances to replace hierarchical or pyramid-type land use districts with districts that accommodate their intended land uses to the exclusion of others, including the establishment of one or more industrial districts that restrict the use of industrial land for non-industrial uses.
- 2. Amend the plan commission rules of procedure, docketing, etc., to include code enforcement actions.
- 3. Using this comprehensive plan as a guide, review all development projects for their ability to, among other things, improve mobility, increase the mix of housing types and price points, and construct or otherwise incorporate components or features that benefit the larger community.
- 4. Make training for elected and appointed officials a part of their duties.
- 5. Mitigate the economic impacts of wind turbines by considering the creation of community wind projects, good-neighbor payments, independent community funds, or some combination thereof, to more evenly distribute the direct economic benefits of wind energy production across the community.
- 6. Mitigate any real or perceived impact to local property values through the use of strategically placed landscaping or trees.
- 7. Mitigate the aesthetic impacts of wind turbines by requiring that they utilize similar turbine types to create consistency and uniformity within a project area, select turbines of higher generating capacity so that fewer turbine installations are necessary to achieve a given

energy output, and place as much of the electrical infrastructure below ground.

8. Mitigate the common stress symptoms that can result from wind turbines by using predictive noise propagation models to better understand the levels of noise that potential neighbors are likely to experience, place upper bounds on the change from ambient noise resulting from wind energy facilities, and require the use of wind farm modeling software tools that have features that facilitate communication and mitigation of shadow flicker.



Develop and publish a list of community benefits, unique to Henry County, that are a direct or indirect result of the presence of alternative sources of energy.

Reaffirm the county's commitment to good governance.



Action Steps

9

- 1. Develop and adopted zoning ordinance amendments that reflect the difference between populated, urban areas, and suburban areas.
- 2 Employ a full-time County attorney who can address all legal matters for the county.
- 3. Conduct a count wide, cross-district utility rate study to accurately account for increasing operating costs NC and ensure that each utility is self-sufficient; and further ensure that stormwater is studied as a separate and distinct public utility, and that residences and businesses that are currently on well or septic, or both are factored into the analyses.
- Officially establish the existing site development plan review committee with representation from the planning commission, building commission, sheriff's department, fire department, water and sewer utilities, engineering department, surveyor's office, and the health department to review and, on a stamp provided by the planning and zoning department, sign off on all development proposals.
- Because it is a competitive advantage of Henry County, 5. continue the strategic investment and use of Food & Beverage tax revenues by: a) requiring that applicants demonstrate how their funding request(s) advances one or more strategies of this Comprehensive Plan as a part of the application and evaluation process; and b) pursue legislation that would renew the county's ability to issue bonds payable from the Food & Beverage tax.
- Improve communication about the various decisionmaking processes so as to become highly transparent in all matters related to land use planning and zoning.

- 7. Restructure the operation and maintenance of the county's government website to better facilitate the dissemination of the information that it is intended to contain, without imposing a separate cost-burden to anyone agency or department.
- 8. Establish a non-reverting fund to allow the building inspector to send out violation letters and, when necessary, remove unsafe structures.
- Reallocate funds as necessary to ensure that zoning and permitting fees are able to be used for the interpretation, administration, and enforcement of local regulations.



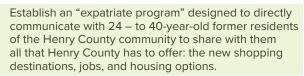
STRATEGY

Advance local efforts to innovate and create, beginning with the retention and expansion of existing businesses and direct outreach to past graduates.



Action Steps

- 1. Using a series of ideal industrial land characteristics as evaluation criteria, identify and then protect the county's prime industrial land, which is – as the previous pages explain - inclusive of the county's prime agricultural land.
- 2. Modernize the county's definitions for manufacturing uses and better distinguish between what is happening or present on-site at any given time (performance). rather than the nature of what are otherwise accessory uses to the manufacturing operations (e.g., outside storage), and allow for more land uses categories related to manufacturing, including: artisan, light, medium, heavy, hazardous, and the processing and packaging of food and beverages for human or animal consumption.



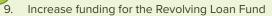
- 4. Prepare a site development plan for the I-70/SR 3 interchange (Exit 123) as a top priority, followed by the I-70/Wilbur Wright Road interchange (Exit 131).
- Complete a cluster analysis with a supply chain focus 5. to identify target industry sectors; match existing local businesses to a cluster and market to fill the gaps, and map out the various location of the production cycles.
- 6. Grow the county's industry roundtable for business-tobusiness networking and problem-solving.

NC

NC



- Enhance the county's BR&E initiatives to improve upon or include: an annual survey, business appreciation program, awards program.
- 8. Update and maintain the countywide clearing house for financing information for businesses, including local sources for micro-enterprise loans, angel financing, small-business investment corporations and venture capital funds and then seed the fund(s). NC



- 10. Work with local businesses to increase the visibility of the opportunities to buy local.
- 11. Create a gateway master plan.
- 12. Purchase additional land for light and heavy industrial use.
- 13. Continue to seek funding to extend the New Castle-Henry County airport runway to 5,000 feet.
- 14. Rebuild rail spur along CNC railroad in New Castle.
- 15. Explore the establishment of a transload facility on CNC RR at former Firestone Plant.
- 16. With the exception of the Knightstown exit, allow for the incorporation of commuter infrastructure in future developments at one or more of the county's interchanges.

Enhance the local quality of life offered by the various communities throughout the county.



Action Steps

- Create and maintain a five-year parks master plan to guide capital planning and funding of all parks (municipal or county) within the county and become eligible for grant programs administered by the Indiana Department of Natural Resources, Division of Outdoor Recreation, and others.
- NC 2. Using universal design standards, develop and adopt a plan to make every playground in the county accessible over time, and determine if a similar goal is attainable for all government facilities to create a built environment that goes beyond what is required of the Americans with Disabilities Act (ADA) and improves the experience for people of all ages and abilities.
- 3. Perform an asset inventory designed to identify existing community assets – those structures, places, and services that contribute to the current quality of life experienced by residents – to facilitate asset-based planning and community development decisions and contribute to the promotion of Henry County as a tourist destination.
- Revise the local zoning ordinance to allow dependent care facilities in non-residential and residential districts; and in all but a few instances, allow them by right.
- 5. Develop a management plan for the Big Blue River, and address the issues and opportunities associated with canoe/kayak access, parking, picnic shelters or pavilions, interpretive signage and exhibits, trails, and the establishment of user fees.
- 6. Conduct an economic impact study of Henry County's tourism destinations and events to quantify their economic impact to the local community.

- 7. Create a media relations and marketing plan for Henry County.
- 8. Develop a set of alternative dispute resolution mechanisms to address tourism related conflicts that cannot be resolved by consensus-based processes between interested parties.
- 9 Establish a community calendar and clearing house for all tourism destinations and events.
- 10. Study the feasibility of including overnight cabins at Memorial park, Summit Lake State Park and Westwood Park Reservoir.





Improve the County's position in terms of its collective ability to operate and maintain the County's public assets and liabilities.



- 1. Because it is a competitive advantage of Henry County, continue the strategic investment and use of Food & Beverage tax revenues by: a) requiring that applicants demonstrate how their funding request(s) advances one or more strategies of this Comprehensive Plan as a part of the application and evaluation process; and b pursue legislation that would renew the county's ability to issue bonds payable from the Food & Beverage tax.
- 2. Revisit all local transportation or utility-related plans and then develop and adopt both a longrange, multimodal transportation plan and a capital improvement plan that considers the possibility of reducing the total number of paved lane miles in some areas, and that only proposes new (public) roads in areas where it greatly improves mobility and economic development efforts throughout the county.
- 3. Update the county's subdivision control ordinance to limit development in unincorporated areas, especially the development of civic, institutional, or public-serving uses (i.e., schools, jails, hospitals,

etc.), or rural residences in areas where the primary land use is (or should be) agricultural uses.

- 4. Develop, adopt, and maintain a five-year parks and recreation master plan for all of Henry County.
- 5. Establish and adopt a set of evaluation criteria for extending public or private water and sewer giving consideration to:

Strategy

Action Steps



existing and planned development, environmentally sensitive areas, economic development needs and opportunities, the opportunity costs associated with not extending water and sewer utilities, and the long-term fiscal impacts of extending water and sewer utilities.

- Using the Safe Route to Schools program as a guide, 6. develop and adopt a set of school citing criteria for new or consolidating schools.
- 7. Establish open space protections in all future planning efforts to adequately buffer the airport from noise compatibility or encroachment issues that are often introduced by neighboring development.
- 8. Consider whether or not regulations need to be put in place to prohibit certain types of development (e.g., residential) from locating within close proximity to the airport.

Strategy

Plan for the continuation, expansion, and growth of agricultural uses and agriculture-related businesses.



- Revise local regulations to require the granting of a 1. commission-approved use for residential development in agricultural areas, as illustrated on the future land use and transportation map.
- 2. Work to define and map prime farmland, updating the future land use and transportation map accordingly.
- 3. Modify existing zoning district classifications and regulations to reflect a multi-tiered approach to regulating agricultural land to better differentiate between the various types of modern, agricultural land uses that can be accommodated throughout Henry County, and then study the need to initiate commissionsponsored rezonings in response to the new zoning districts that are created.
 - Revise local zoning and subdivision regulations to require all rural residential development to be lowimpact development (e.g. cluster development, and limit all future rural residential developments to the rural residential areas illustrated on the future land use and transportation map.
- 5. Establish a minimum density for residential dwellings in all agricultural zoning districts (e.g., 1 d.u./20 acres in the most intensive agricultural district), and a corresponding minimum lot size for all agriculturally zoned land in the subdivision control ordinance.
- 6. Develop specific use regulations or buffering requirements aimed at minimizing the encroachment of non-farm uses in areas designated as agricultural.
- 7. Raise awareness of common agricultural practices and other realities of rural living.

9. Explore the potential of creating or gaining access to a program that would allow staff to quickly do a cost-benefit analysis of a proposed development and using the information to make data-driven decisions pertaining to individual development proposals.

10. Map or otherwise determine where the county's "location-efficient" development areas (i.e. mixeduse areas) are, and update the future land use and transportation map accordingly.





NC

Action Steps

- 8. Educate the public about CAFOs and Right-to-Farm laws through the creation and dissemination of an informative brochure that is made available in hard copy and electronically.
- 9. Allow smaller, hobby farms or value-added agricultural enterprises as permitted uses in agricultural zoning districts and rural residential zoning districts by right, provided the parcel is relatively large (e.g. greater than 5 acres).
- Allow for the establishment of agritourism businesses, 10. by right, in some zoning districts, provided that the agritoursim is consistent with the primary purposes of the respective agricultural district.

HENRY COUNTY

Strategy

Improve traffic conditions and enhance mobility within and around the county

Action Steps

NC

Develop, adopt and implement a countywide, longrange multimodal transportation plan that considers the roadway and interchange improvements illustrated on the future land use and transportation map.

- 2. Amend all applicable development standard regulations within the county to prohibit curb cuts within so many feet (e.g. 1,000 feet) of an intersection, requiring where necessary frontage roads (for nonresidential developments) and stub streets (for residential subdivisions).
- 3. Limit the number of instances that cul-de-sacs can be used by revising the subdivision control ordinance to include a maximum length (e.g. 500 feet) for all new cul-de-sacs.
- Review, and if necessary revise, the county's roadway 4 cross-sections to ensure that they accommodate, where appropriate, the following modes: vehicles, tractor trailers, farm equipment, multi-purpose trails, sidewalks in developed areas, and public transit.
- 5. Develop, adopt, and implement a mobility management plan to identify the family of transportation services that include a wide range of travel options, services, and modes that are matched to the demographics and needs of the residents of Henry County.
- 6. Create a bicycle and pedestrian connectivity plan in conjunction with (or as a part of the county's longrange transportation plan), with an emphasis on destinations, and complete with a timeline, schedule, and potential funding options by phase.

- Require new residential development to connect to and expand upon the existing (conventional or modified) grid-street pattern of adjacent development to ensure a more efficient transportation network.
- 8. Establish a decision-making matrix for all future capital improvement projects that prioritizes needs over wants, infill development over greenfield development, and those things that local government can control over those things that it cannot.
- 9. Develop, adopt, and implement a ratio for the desired number of intersections per square mile for both non-motorized (e.g., greenways, trails, and sidewalks; on and off-street) and motorized infrastructure in the county's city and village centers.
- 10. Revise regulations within the local zoning and subdivision control ordinances to require larger frontyard setbacks along the county's minor arterials and major collectors to accommodate frontage roads now NC or in the future.
 - 11. Develop, adopt, and adhere to a set of minimum connectivity standards, or index , to be applied uniformly across all city and village centers, using the following minimum standards as a starting point:
 - 12. Municipal Streets characterized by lower speed limits and low carrying capacity. They are often limited in their ability to move traffic longer distances. Local roads are distinguishable from others roads in that their primary purpose is to provide direct access to private properties.
 - 13. County Roads characterized by faster speeds and their ability to carry vehicular traffic and heavy

NC

Develop, adopt, and enforce minimum, on-site landscaping standards for residential development.

- 2. Revise all applicable policies and procedures to tighten regulations pertaining to illegal dumping, abandoned or inoperable vehicles, and outside storage.
- 3. Designate a series of corridors to be enhanced within the countywide, Long-Range Transportation Plan.
- 4. Amend all applicable zoning ordinances to include, among others a "scenic parkway" corridor overlay district and "historic" corridor overlay district, and further regulate development along the county's primary transportation corridors, paying special attention to enhancing site design (e.g., building orientation and layout), landscaping, signage, parking, and lighting, loading and unloading areas, and the citing and screening of outside storage and refuse areas, among other things.
- Amend all applicable zoning ordinances to require unified development signs for unified developments.
- 6. Amend all applicable zoning ordinances to address performance and nuisance standards.
- 7. Develop and adopt regulations that enhance the site, signage, architectural, and landscape design elements to protect and enhance the character of the county's city and town centers, and remove any regulations that are known to perpetuate bad design (e.g., large windowless facades).
- 8. Explore the possibility of creating downtown facade programs for all village centers to help current business owners restore their building facades in accordance with the new design standards.

140

Strategy

Improve the design aesthetic of developed areas and increase efforts to ensure that the condition of privately owned property contributes to the attractiveness of the community.

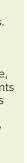


Action Steps



Revise all applicable regulations to expressly permit public art in the form of such things as wall murals, sculptures, and interactive water features throughout the entire county.

10. Incorporate public art in all public improvement projects.



Strategy

Reinvest in existing cities and towns by moderately increasing residential densities and the intensity of non-residential development.



Action Steps

- Ensure that every city and town allows for a mixture of residential and non-residential uses, multimodal transportation options, as well as civic and public gathering spaces all at a walkable scale, but especially the City of New Castle, and areas designated as village centers on the future land use and transportation map.
- Remove minimum off-street parking requirements for 2. all village centers.
- 3. Conduct a retail market assessment of what is missing in each of the village centers.
- 4. Identify specific target areas for blight elimination and redevelopment to create and then maintain an inventory of areas with a number of vacant or abandoned properties.
- 5. Revise most application and permit fee schedules to allow for lower fees that can be applied to projects within areas that include a number of vacant or abandoned properties, or city and town centers.
- 6. Revise all applicable ordinances to allow for more uses to occur within longstanding vacant buildings, by right.
- 7. Publish a set of criteria for land use conversions, in sufficient detail to allow property owners or developers to: 1) determine if the criteria favor preservation over conversion, or vice versa; and 2) perform quick and relatively inexpensive self-assessments to determine whether or not a specific property could meet the criteria.

- Seek funding opportunities for brownfield and blight 8 elimination, and then develop one or more programs in conformance with the funding requirements.
- Revise all applicable ordinances and building codes to 9. allow for the conversion of former industrial buildings or institutions into single- or multi-family housing, or lodging in more urbanized areas, and commercial uses in less populated areas.
- 10. Identify non-residential buildings with adaptive re-use potential
- 11. Revise all applicable ordinances and buildings codes to expressly permit the siting and construction of the missing middle housing types within city and village centers.
- 12. Conduct a parking study for all village centers.



- 20. Limits on how far back buildings can be from the roadway
- 21. Requirements for wider (e.g., 6'- 10') sidewalks
- 22. Require street trees and take the steps necessary to ensure their survival
- 23. Require that everything be scaled to the pedestrian, including but not limited to: buildings, signs, travel lanes, and lighting



- 24. Prohibit parking in all front and side yards
- 25. Require that all developments incorporate common open spaces into the list of features and amenities that they propose.



